Hidalgo County Tax Resale Properties

Legal description for each property as well as the amount of the bid, the STC amount and the Analysis of Bid Received for Tax Resale Property

Linebarger Goggan Blair & Sampson, L.L.P. Attorneys at Law

Board Meeting July 26, 2016

LAW OFFICES

LINEBARGER GOGGAN BLAIR & SAMPSON, LLP

ATTORNEYS AT LAW 205 SOUTH PIN OAK AVE. EDINBURG, TEXAS 78539

Telephone: (956) 383-4500 Facsimile: (956) 383-7820

June 20, 2016

Dr. Shirley A. Reed, President South Texas College 3201 W. Pecan Blvd. McAllen, Texas 78501

RE: TAX RESALE PROPERTIES

Dear Dr. Reed:

On June 7, 2016, our firm held a Tax Resale at the Hidalgo County Clerk Records Management Facility. We placed seventy-eight (78) previously struck-off properties for resale throughout Hidalgo County. The resale of these properties was published in several newspapers throughout Hidalgo County.

Seventy-eight (78) previously struck-off properties located within the District were posted for resale and we received bids on all of these properties. Enclosed for the consideration of the Board of Trustees is an analysis of each bid received, which indicates the amount to be prorated amongst your District and all other taxing jurisdictions. We are also in the process of submitting the bids to the City of Hidalgo, the City of La Villa, the City of Mission, Hidalgo Independent School District, La Joya Independent School District, Sharyland Independent School District, Valley View Independent School District, South Texas Independent School District and Hidalgo County for their consideration.

If you have any questions or require further information, please do not hesitate to call me.

Very truly yours,

LINEBARGER GOGGAN BLAIR & SAMPSON, LLP

Kelly R. Salazar

Attorney for the Firm

LINEBARGER GOGGAN BLAIR & SAMPSON, LLP JUNE 7, 2016 TAX RESALE LIST SOUTH TEXAS COLLEGE

| AMOUNT FOR DISTRICT | 8996.17 | \$558.00 | \$1,064.46 | \$661.80 | 5935.60 | \$258.25 | \$273.78 | \$196.35 |
|------------------------|--|--|--|---|--|--|--|--|
| AMOUNT OF BID | \$20,000.00 | \$13,500.00 | \$19,000.00 | \$15,500.00 | \$20,000.00 | 87,000.00 | \$12,000.00 | 55,700.00 |
| OPENING BID | \$75,100.00 | \$15,910.00 | \$13,635.00 | \$23,890.00 | \$26,780,00 | 817,770.00 | \$59,830.00 | 59,140.00 |
| ACCOUNT NUMBER | S\$950-00-027-0005-04 | V0560-00-000-0086-00 | L6050-00-000-0098-00 | S3567-00-000-0126-00 | T4530-01-000-0008-00 | L6050-00-000-0158-00 | C7670-00-000-0009-00 | V0565-00-000-0006-00 |
| LEGAL DESCRIPTION | Being 6.89 Acres, More Or Less, Out Of Lot 5, Block 27, Steele And Pershing Subdivision, Porciones 67 And The East One-Half Of 67, Hidalgo County, Texas And Consisting Of 8.0 Acres, More Or Less, More Particularly Described At Volume 1427, Page 856 Et Seq. Deed Records Of Hidalgo County, Texas, SAVE AND EXCEPT, 1.11 Acres, More Or Less, Being More Particularly Described In Volume 1501, Page 344 Et Seq. Deed Records Of Hidalgo County, Texas. | Lot 86, Valle Alto Subdivision, Hidalgo County, Texas Being That Property More Particularly Described In A Gift Warranty Deed Recorded At County Clerk's File Number 345636, Official Public Records Of Hidalgo County, Texas. | The West 1/2 Of Tract 98, Los Ejidos De Reynosa Viejo, Hidalgo County, Texas, According To The Map Or Plat Thereof, Recorded In Volume 7, Pages 5-8, Map Records Of Hidalgo County, Texas; SAVE & EXCEPT However, That Certain 0.248 Acre Tract Described In Clerk's File #1171204, Official Records Of Hidalgo County, Texas. | Lot 126, Silverado West Subdivision, Being A Resubdivision Out Of Tract 384, Los Ejidos De Reynosa Viejo Grant, Hidalgo County, Texas, According To The Map Or Plat Thereof Recorded In Volume 26, Page 90, Map Records, Hidalgo County, Texas. | All Of Lot Eight (8), 3 Diamonds Subdivision Unit No. 1, Hidalgo County, Texas, According To The Map Or Plat Thereof Recorded In The Office Of The County Clerk Of Hidalgo County, Texas, And More Particularly Described In That Deed Dated February 27, 2002 From 3 Diamonds Corporation, A Texas Corporation To Thelma C. Cardenas And Adelita Longoria, Recorded In Document No. 1072108, Official Records, Hidalgo County, Texas. | Tract 158 Of Share 31, Los Ejidos De Reynosa Viejo Grant, Hidalgo County, Texas, According To The Map Or Plat Thereof Recorded In Volume 7, Page 5, Map Records Of Hidalgo County, Texas And Carried On The Tax Roll As .66 Of An Acre, More Or Less, Lot 158, Los Ejidos De Reynosa, Hidalgo County, Texas. | Lot 9, Colonia San Miguel, Hidalgo County, Texas, And Being More Particularly Described In Clerk's File Number 1637518, Official Records, Hidalgo County, Texas. | Lot 6, Valle Bella Subdivision, Hidalgo County, Texas, According To The Map Or Plat Thereof, Recorded In Volume 22, Page 15, Map Records Of Hidalgo County, Texas. |
| SUIT NO. | T-1138-11-G & T-979-04-G 1 | T-452-08-1 | T-2110-14-E 3 | T-1782-11-J 4 | T-1766-09-F 5 | T-1675-12-C 6 | T-1659-08-G | T-686-08-A |

| SUIT NO. | LEGAL DESCRIPTION | ACCOUNT NUMBER | OPENING | AMOUNT OF BID | AMOUNT FOR |
|-------------------|--|----------------------|-------------|------------------|------------|
| T-675-11-C 9 | Lot 29, Block 6, Texan Gardens, Hidalgo County, Texas, According To The Map Or Plat Thereof Recorded In The Office Of The County Clerk Of Hidalgo County, Texas, And Being More Particularly Described In That Warranty Deed With Vendor's Lien Recorded On March 29, 2004, Document Number 1314886, Official Records, Hidalgo County, Texas, And Carried On The Tax Rolls As Texan Gardens Lot 29 Block 6 10.00ac. | T2200-00-006-0029-00 | \$43,340.00 | \$20,000.00 | 8955.13 |
| T-0260-13-B 10 | A Tract Of Land Out Of Lot 6 Of A Resubdivision Of Tracts 244 And 250 Of The Partition Of Porciones 38, 39 And 40, Hidalgo County, And Further Described By The Metes And Bounds In That Warranty Deed Recorded In Volume 1462, Pages 324 & 325 Of The Deed Records Of Hidalgo County, Texas On November 5, 1975 Subject To An Access Easement Across The South 20 Feet Thereof. | 10038-00-000-0244-57 | \$35,250.00 | 83,000.00 | \$19.02 |
| T-0260-13-B 11 | A Tract Of Land Out Of Lot 6 Of A Resubdivision Of Tracts 244 And 250 Of The Partition Of Porciones 38, 39 And 40, Hidalgo County, And Further Described By The Metes And Bounds In That Warranty Deed Recorded On August 3, 1993, Document Number 336140, Official Records Of Hidalgo County, Texas, Including The Access Easement Described Therein. | 10038-00-000-0244-58 | \$13,770.00 | 8500.00 | 80.00 |
| T-047-04-B | 5.00 Acres, More Or Less, Being All Of Tract No. 70, Out Of Share No. 158, Los Ejidos De Reynosa Viejo Grant, Hidalgo County, Texas, According To The Decree Of Partition Issued In Cause No. 5000 Filed In The 92nd District Court, Hidalgo County, Texas, Said Decree Partition Filed In Volume Dated January 23, 1935, And Described In Final Decree Styled Ramon Vela Etal Vs. American Rio Grande Land And Irrigation Company Etal, Recorded In Volume 408, Page 8, Deed Records Of Hidalgo County, Texas And More Particularly Described In The Map Or Plat Records Recorded In The County Clerk's Records In Volume 7, Pages 5-8, Map Records, Hidalgo County, Texas. | L6050-00-000-0070-00 | \$33,970.00 | \$20,000.00 | S705.12 |
| T-1222-10-1 13 | 2.575 Acres, More Or Less, Situated In The San Jose Tract, Hidalgo County, Texas, As Described In Share 23 In Partition Judgment Dated September 19, 1921, From Gumeuindo C. Solis Et Al To Esteban Cano Et Al, In Volume 133, Page 539, Deed Records Of Hidalgo County, Texas. | J1200-01-023-0000-00 | \$24,330.00 | \$16,000.00 | \$828.24 |
| T-0234-14-D 14 | Lot 17, Block 34, La Villa Original Townsite, Hidalgo County, Texas, According To The Map Or Plat Thereof Recorded In Volume 4, Page 21, Map Records, Hidalgo County, Texas. | L2050-00-034-0017-00 | 568,680.00 | \$13,000.00 | \$496.48 |
| T-0222-13-F 15 | Lots 6 And 7, Block 30, Original Townsite To The City Of La Villa, Hidalgo County, Texas, As Described In Volume 1630, Page 830, Deed Records Of Hidalgo County, Texas. | L2050-00-030-0006-00 | \$16,180.00 | \$10,000.00 | \$408.30 |
| T-919-09-E | Lots 18 And 19, Block 33, Original Townsite Addition, An Addition To The City Of La Villa, Hidalgo County, Texas, As Described In Volume 521, Page 495, Deed Records Of Hidalgo County, Texas. | L2050-00-033-0018-00 | \$16,125.00 | 86,500.00 | 898.16 |
| Т-530-05-Н | The West 50 Feet Of The East 100 Feet Of Lot 9, Block 1, East Side Addition, An Addition To The Town Of La Villa, Hidalgo County, Texas, According To The Map Or Plat Thereof, Recorded In Volume 8, Page 21, Map Records Of Hidalgo County, Texas. | E1400-00-001-0009-02 | \$35,090.00 | 87,500.00 | \$222.68 |

| AMOUNT FOR DISTRICT | \$293.00 | \$202.71 | \$63.64 | \$223.64 | \$346.95 | 80.00 | 877.00 | \$158.61 | \$103.44 | 8511.35 |
|---------------------|---|--|---|--|---|---|--|--|--|--|
| AMOUNT OF BID | 89,500.00 | 88,000.00 | 86,000.00 | \$14,000.00 | 89,500.00 | \$1,000.00 | \$2,100.00 | \$17,500.00 | 86,100.00 | \$18,600.00 |
| OPENING BID | \$18,700.00 | \$20,050.00 | \$10,025.00 | \$23,450.00 | \$16,770.00 | \$28,790.00 | \$2,850.00 | \$25,690.00 | \$22,895.00 | \$23,260.00 |
| ACCOUNT NUMBER | L2050-00-051-0007-00 | L2050-00-052-0001-00 | E1400-00-002-0005-00 | E1400-00-002-0008-00 | P1800-01-000-0001-00 & P1800-01-000-0004-00 | S2950-00-000-0446-21 | S5303-00-000-0019-00 | S5250-01-013-0007-00 | S2950-00-000-0182-57 | C4700-00-018-0006-00 |
| LEGAL DESCRIPTION | Lots 7 And 8, Block 51, Original Townsite Addition, City Of La Villa, Hidalgo County, Texas, As Described In Clerk's File #436808, Deed Records Of Hidalgo County, Texas. | Lot 1, Block 52, Original Townsite Addition, An Addition To The Town Of La Villa, Hidalgo County, Texas, As Described In County Clerk's Document File Number 1222368, Deed Records Of Hidalgo County, Texas. | Lot 5, Block 2, Eastside Addition, An Addition To The City Of La Villa, Hidalgo County, Texas, As Described In Volume 934, Page 144, Deed Records Of Hidalgo County, Texas. | Lot 8, Block 2, Eastside Addition, An Addition To The City Of La Villa, Hidalgo County, Texas, As Described In Deed Dated October 18, 1951, From Jesusa C. Hinojosa, Et Vir To Carlos Martinez, Recorded In Volume 732, Page 221, Deed Records Of Hidalgo County, Texas. | Tract 1: Lot 1, Palm Village Subdivision, Unit 1, An Addition To The City Of Mission, Hidalgo County, Texas, According To The Map Or Plat Thereof, Recorded In Volume 20, Page 40, Map Records Of Hidalgo County, Texas. And Tract 2: Lot 4, Palm Village Subdivision, Unit 1, An Addition To The City Of Mission, Hidalgo County, Texas, According To The Map Or Plat Thereof, Recorded In Volume 20, Page 40, Map Records Of Hidalgo County, Texas. | The West 10 Acres, More Or Less, Out Of The South 20 Acres Of Lot 446, John H. Shary Subdivision, Described In Deed Volume 1430, Page 429, Deed Records Of Hidalgo County, Texas, Save And Except An 8.50 Acre Tract Described In Deed Volume 1959, Page 81, Conveyance By Metes And Bounds 8.70 Acres, More Or Less, A 0.50 Acre Tract Described In Deed Volume 2000, Page 721 And A 0.447 Acre Tract Described In Deed Volume 2011, Page 127, All In Deed Records Of Hidalgo County, Texas Leaving A Residue Of 0.36 Acres, More Or Less. | Lot 19, Spanish Groves Subdivision, A Subdivision In Hidalgo County, Texas, According To The Map Or Plat Thereof, Recorded In Volume 44, Page 85, Plat Records Of Hidalgo County, Texas. | Lot 7 Block 13, Southwest Addition, Hidalgo County Texas, As Per Map Recorded In Volume 12 Page 36 Map Records, Hidalgo County, Texas. | 0.19 Acres, More Or Less, Out Of Lot 182, John H. Shary Subdivision, A Subdivision To Hidalgo County, Texas, As Described In Volume 2800, Page 622, Official Records Of Hidalgo County, Texas. | Lot No. 6, Block 18, Citrus Bay Subdivision, An Addition To The City Of Pharr, Texas According To The Map Or Plat Thereof Recorded In The Office Of The County Clerk Of Hidalgo County, Texas And More Particularly Described In That Deed Dated April 17, 1981 From Citrus Lake Development Corporation To Eduardo De La Parra Y. Echalaz A/K/A Eduardo De La Parray Y. Echalaz, Recorded In Volume 1774, Page 703, Real Property Records, Hidalgo County, Texas. |
| SULL NO. | T-041-07-E 18 | T-030-05-C 19 | T-027-05-1 20 | T-027-05-1 21 | T-1277-11-B 22 | T-1086-08-E | T-951-11-J 24 | T-561-98-A 25 | T-207-10-G & T-847-04-A 26 | Т-2757-09-Е |

| | | | | I | | | 1 | T | | |
|---------------------|--|---|--|---|--|---|--|--|---|---|
| AMOUNT FOR DISTRICT | \$523.26 | 8609.60 | \$453.45 | \$3,598.65 | 8510.00 | \$686.45 | \$428.00 | \$700.35 | 8918.60 | \$1,039.38 |
| AMOUNT OF BID | \$11,000.00 | \$14,100.00 | \$11,000.00 | \$73,000.00 | \$14,500.00 | \$15,600.00 | \$13,000.00 | \$15,100.00 | \$20,500.00 | 819,800.00 |
| OPENING BID | \$18,750.00 | \$16,470.00 | \$31,550.00 | \$11,480.00 | \$24,395.00 | \$20,100.00 | \$12,430.00 | \$11,150.00 | \$38,695.00 | \$20,580.00 |
| ACCOUNT NUMBER | S5070-00-000-0062-00 | B5400-00-002-0012-00 | H0450-00-100-0005-00 | K2400-00-000-0375-00 | V3820-00-000-0018-00 | C4700-00-020-0004-00 | H2650-00-006-0014-00 | V3555-00-000-0115-00 | P6400-00-018-0010-00 | C5353-00-000-0027-00 |
| LEGAL DESCRIPTION | Lot 62, Southside Village Subdivision, Hidalgo County, Texas, According To The Map Or Plat Thereof, Recorded In Volume 88, Page 141, Map Records Of Hidalgo County, Texas. | Lot 12, Block 2, Bustamente Subdivision, Hidalgo County, Texas, According To The Map Or Plat Thereof, Recorded In Volume 12, Page 46, Map Records Of Hidalgo County, Texas. | Lots 5 And 6, Block 100, Third Addition To Hackberry Addition, An Addition In The City Of Pharr, Hidalgo County, Texas, According To The Map Or Plat Thereof, Recorded In Volume 7, Page 26, Map Records Of Hidalgo County, Texas. | The Northeast 2.33 Acres, More Or Less, Out Of Lot 375, Kelly Tract Subdivision, A Subdivision In The City Of Pharr, Hidalgo County, Texas, As Described In Clerk's File #1105302, Official Records Of Hidalgo County, Texas. | All Of Lot Eighteen (18), Of Villas Del Valle, Hidalgo County, Texas, According To The Map Or Plat Thereof Recorded In The Office Of The County Clerk Of Hidalgo County, Texas, And Being More Particularly Described In That Warranty Deed Recorded On July 5, 1990 In Volume 2936, Page 335, Document Number 169055, Official Records, Hidalgo County, Texas, Carried In Tax Rolls As VILLAS DEL VALLE LOT 18. | Lot 4, Block 20, Citrus Bay Subdivision, A/K/A Citrus Bay Unit No. 2, An Addition To The City Of Pharr, According To The Map Or Plat Thereof Recorded In The Office Of The County Clerk Of Hidago County, Texas, And More Particularly Described In That Deed Dated March 7, 1981 From Citrus City Lake Development Corporation To Jorge Saide Handal And Wife Myrna Garza T. De Saide Recorded In Volume 1753, Page 314, Real Property Records, Hidalgo County, Texas. | Lot 14, Block 6, Hidalgo Park Estates, A Subdivision In Hidalgo County, Texas, According To The Map Or Plat Thereof, Recorded In Volume 14, Page 12, Map Records Of Hidalgo County, Texas. | Lot One Hundred Fifteen (115), VILLA DEL NORTE SUBDIVISION, Hidalgo County, Texas, According To The Map Or Plat Thereof Recorded In Volume 29, Page 34-B, Of The Map Records In The Office Of The County Clerk Of Hidalgo County, Texas. | Lot Ten (10), Block Eighteen (18), Original Townsite Of Pharr, According To The Map Or Plat Thereof Recorded In The Office Of The County Clerk Of Hidalgo County, Texas And More Particularly Described In That Deed Dated June 25, 1935 From Martina Laredo To Alfonso Flores, Recorded In Volume 406, Page 216, Real Property Records, Hidalgo County, Texas. | All Of Lot 27, Citrus Trails Subdivision, Hidalgo County, Texas, According To The Map Or Plat Thereof Recorded In The Office Of The County Clerk Of Hidalgo County, Texas, And Being More Particularly Described In That Warranty Deed With Vendor's Lien Recorded On May 8, 1998 In Document Number 675878, Official Records, Hidalgo County, Texas. |
| SUIT NO. | T-2644-12-G 28 | Т-2567-13-Н 29 | T-2014-13-G 30 | T-1456-12-A 31 | T-1237-11-B 32 | Т-1179-10-F 33 | T-1107-14-D 34 | Т-0992-14-Н 35 | T-840-10-A 36 | T-695-11-1 |

| The West 108 Feet Of The East 248 Feet Of The North 100 Feet Of The East Hand 70 Block "For Of The Adjacent Acreage To The Pharr Townsite In Hidalgo County, Texas, According 10 The Map Of Plat Therof Recorded On January 6, 1938 In Volume 906, Page 341, Document Number 777, Deed Records, Hidalgo County, Texas, And Being More Particularly Described In The Adjacent To The Map Of Plat Therof Pharr, Hidalgo County, Texas, According 10 The Map Of Plat Therof Recorded In The Office Of The County Clerk Of Hidalgo County, Texas, And Being More Particularly Described In The May Texa and Being More Particularly Described In The Map Office Of The County Clerk Of Hidalgo County, Texas, And Being More Particularly Described In The May Texa and Being More Particularly Described In The May Texas, And Being More Particularly Described In The Warranty Deed Recorded In The Office Off The County, Texas. And Being More Particularly Described In The Warranty Deed Recorded In The Office Off The County, Texas. Lot 78, South Creek Subdivision, A Subdivision In Hidalgo County, Texas. Lot 78, South Creek Subdivision, A Subdivision In Hidalgo County, Texas. All Of Lot 118, Crown Point Estates Phase 2, An Addition To The City Of Off Hidalgo County, Texas, An Addition To The City Of Off Pharr, Hidalgo County, Texas, An Addition To The City Of Pharr, Hidalgo County, Texas, An Described In Volume 1754, Page 55, Deed Records Off Hidalgo County, Texas, An Described In Volume 1754, Page 55, Deed Records Off Hidalgo County, Texas, An Described In Volume 1754, Page 55, Deed Records Off Hidalgo County, Texas, An Described In Volume 1754, Page 55, Deed Records Off Hidalgo County, Texas, An Described In Volume 1754, Page 55, Deed Records Off Hidalgo County, Texas, An Described In Volume 1754, Page 55, Deed Records Off Hidalgo County, Texas, An Described In Volume 1754, Page 55, Deed Records Off Hidalgo County, Texas, According To The City Off Pharr, Hidalgo County, Texas, According To The City Off Pharr, Hidalgo County, Texas, According To The Cit | \$21,150.00 | Old | |
|--|-------------|-------------|------------|
| | | 515,000.00 | \$643.50 |
| | 817,550.00 | \$20,000.00 | 8920.00 |
| | \$43,020.00 | \$40,500.00 | \$2,297.70 |
| | \$22,110.00 | \$17,000.00 | 8791.70 |
| | \$25,870.00 | \$15,100.00 | \$379.92 |
| | \$25,870.00 | \$15,100.00 | \$379.92 |
| | \$22,285.00 | \$19,100.00 | 866.56 |
| | \$18,400.00 | \$21,500.00 | \$1,008.15 |
| Lot Two (2), Block Five (5), Hidalgo Park Estates, Hidalgo County, Texas, According To The Map Or Plat Thereof Recorded In The Office Of The County Clerk Of Hidalgo County, Texas And More Particularly Described In That Deed Dated October 6, 1993 From Hidalgo Park Estates, Inc. To Jose Galindo (Amado), Recorded In Document No. 894753, Official Records, Hidalgo County, Texas | \$16,955.00 | \$14,100.00 | \$238.82 |

| AMOUNT FOR DISTRICT | \$604.65 | |
|------------------------|--|-------------|
| AMOUNT OF BID | \$29,000.00 | |
| OPENING | 8179,330,00 | |
| ACCOUNT NUMBER | J5250-00-003-0001-00, J5250-00-003-0001-00, J5250-00-003-0002-00, J5250-00-003-0005-00, J5250-00-003-0006-00, J5250-00-003-0000-00, J5250-00-003-0010-00, J5250-00-003-0011-00, J5250-00-003-0011-00, J5250-00-003-0011-00, J5250-00-003-0011-00, J5250-00-004-0001-00, J5250-00-004-0001-00, J5250-00-004-0001-00, J5250-00-004-0001-00, J5250-00-004-0001-00, J5250-00-004-0001-00, J5250-00-004-0010-00, J5250-00-004-0010-00, J5250-00-004-0011-00, J5250-00-004-0011-00, J5250-00-004-0011-00, J5250-00-004-0011-00, J5250-00-005-0001-00, J5250-00-005-0001-00, J5250-00-005-0001-00, J5250-00-005-0001-00, J5250-00-005-0001-00, J5250-00-005-0001-00, J5250-00-005-0001-00, J5250-00-005-0001-00, J5250-00-005-0001-00, | (30 Tracts) |
| LEGAL DESCRIPTION | Lots 1-12, Block 3, Jessup's Subdivision, Lots 1-12, Block 4, Jessup's Subdivision, and Lots 1-6, Block 5, Jessup's Subdivision, A Subdivision In Hidalgo County, Texas, According To The Map Or Plat Thereof, Recorded In Volume 8, Page 36, Map Records Of Hidalgo County, Texas. Texas. | |
| SUIT NO. | T-1100-05-B 47 | |

Total \$28,056.54

STYLE OF CASE: T-1138-11-G & T-979-04-G; HIDALGO I.S.D., AND SOUTH TEXAS COLLEGE VS ELOISA HERNANDEZ

LEGAL DESCRIPTION: Being 6.89 Acres, More Or Less, Out Of Lot 5, Block 27, Steele And Pershing Subdivision, Porciones 67 And The East One-Half Of 67, Hidalgo County, Texas And Consisting Of 8.0 Acres, More Or Less, More Particularly Described At Volume 1427, Page 856 Et Seq. Deed Records Of Hidalgo County, Texas, SAVE AND EXCEPT, 1.11 Acres, More Or Less, Being More Particularly Described In Volume 1501, Page 344 Et Seq. Deed Records Of Hidalgo County, Texas.

S5950-00-027-0005-04

PROPERTY LOCATION: SEE MAP

JUDGMENT DATE: April 3, 2014 DATE OF TAX SALE: March 3, 2015

YEARS IN JUDGMENT: 2003-2013 SHERIFF'S DEED RECORDED: March 2, 2015

AMOUNT OF JUDGMENT: \$45,763.47 DATE OF TAX RESALE: June 7, 2016

COSTS OF SALE: \$3,397.15

AMOUNT OF BID: \$20,000.00

CURRENT APPRAISED VALUE: \$90,154.00 VALUE AT JUDGMENT: \$143,168.00

| Entity Name | Judgment Amount Due Each Entity | Percentage To Be Received | Amount You Will Receive |
|--------------------------------|------------------------------------|---------------------------------|----------------------------|
| Hidalgo I.S.D. | \$29,950.87 | 65% | \$10,791.85 |
| South Texas I.S.D. | \$843.72 | 2% | \$332.06 |
| South Texas College | \$2,583.85 | 6% | \$996.17 |
| Hidalgo County | \$11,101.62 | 24% | \$3,984.68 |
| Hidalgo Co. Drain. Dist. No. 1 | \$1,283.41 | 3% | \$498.09 |

COMMENTS: PLEASE APPLY PROCEEDS PURSUANT TO TEXAS PROPERTY TAX CODE SECTION 34.06 (B) - (E). JUDGMENT YEARS ARE TO BE PAID BEFORE POST JUDGMENT YEARS. ANY REMAINING BALANCE SHOULD BE REMOVED.

BIDDER: Tax Ranch, LLC, 3910 W. Freddy Gonzalez, Edinburg, TX 78539



S 21st St E Hibiscus Ave 22nd St Faulconer Rd Doffin Canal Rd ilconer Rd E Ithica Ave 23rd St S 25th St poffin Canal Rd S McColl Rd Doffin Canal Rd

STYLE OF CASE: T-452-08-I; VALLEY VIEW I.S.D., CITY OF HIDALGO AND SOUTH TEXAS COLLEGE VS FRANCISCO SIERRA ACUNA

LEGAL DESCRIPTION: Lot 86, Valle Alto Subdivision, Hidalgo County, Texas Being That Property More Particularly Described In A Gift Warranty Deed Recorded At County Clerk's File Number 345636, Official Public Records Of Hidalgo County, Texas.

V0560-00-000-0086-00

PROPERTY LOCATION: 3001 MONTERREY STREET

JUDGMENT DATE: July 21, 2009

DATE OF TAX SALE: June 1, 2010

YEARS IN JUDGMENT: 1993-2008

SHERIFF'S DEED RECORDED: July 27, 2010

AMOUNT OF JUDGMENT: \$8,069.14

DATE OF TAX RESALE: June 7, 2016

COSTS OF SALE: \$2,340.00

AMOUNT OF BID: \$13,500.00

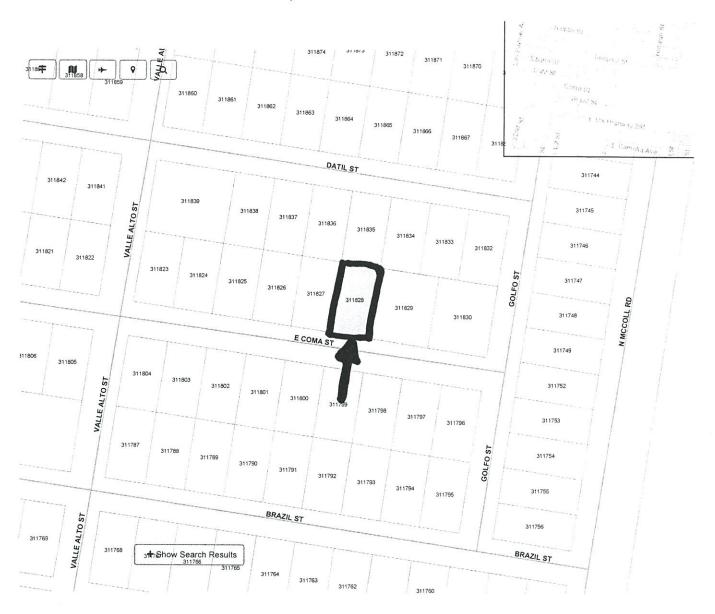
CURRENT APPRAISED VALUE: \$19,793.00 VALUE AT JUDGMENT: \$17,661.00

| Entity Name | Judgment Amount Due Each Entity | Percentage To Be Received | Amount You Will Receive |
|--------------------------------|------------------------------------|---------------------------------|----------------------------|
| Valley View I.S.D. | \$4,288.16 | 53% | \$5,914.80 |
| City of Hidalgo | \$933.13 | 11% | \$1,227.60 |
| South Texas I.S.D. | \$158.99 | 2% | \$223.20 |
| South Texas College | \$410.43 | 5% | \$558.00 |
| Hidalgo County | \$2,059.87 | 26% | \$2,901.60 |
| Hidalgo Co. Drain. Dist. No. 1 | \$218.56 | 3% | \$334.80 |

COMMENTS: PLEASE APPLY PROCEEDS PURSUANT TO TEXAS PROPERTY TAX CODE SECTION 34.06 (B) - (E). JUDGMENT YEARS ARE TO BE PAID BEFORE POST JUDGMENT YEARS. ANY REMAINING BALANCE SHOULD BE REMOVED.

BIDDER: ACJ LLC, 409 E. Ridge Road, Pharr, TX 78577







STYLE OF CASE: T-2110-14-E; LA JOYA I.S.D., AND SOUTH TEXAS COLLEGE VS JAVIER SAENZ

LEGAL DESCRIPTION: The West 1/2 Of Tract 98, Los Ejidos De Reynosa Viejo, Hidalgo County, Texas, According To The Map Or Plat Thereof, Recorded In Volume 7, Pages 5-8, Map Records Of Hidalgo County, Texas; SAVE & EXCEPT However, That Certain 0.248 Acre Tract Described In Clerk's File #1171204, Official Records Of Hidalgo County, Texas.

L6050-00-000-0098-00

PROPERTY LOCATION: 1713 MILITARY ROAD

JUDGMENT DATE: April 29, 2015

DATE OF TAX SALE: Aug. 4, 2015

YEARS IN JUDGMENT: 2000-2014 SHERIFF'S DEED RECORDED: Sept. 8, 2015

AMOUNT OF JUDGMENT: \$11,503.18 DATE OF TAX RESALE: June 7, 2016

COSTS OF SALE: \$1,259.00

AMOUNT OF BID: \$19,000.00

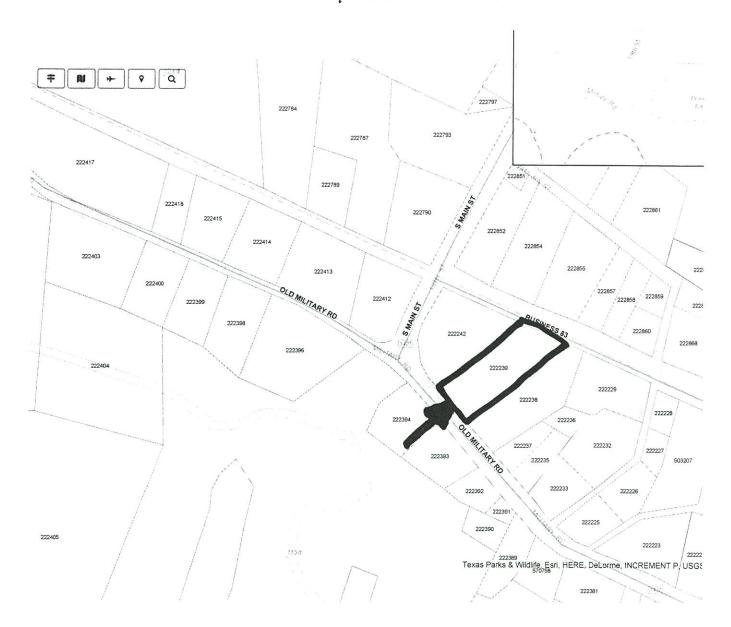
CURRENT APPRAISED VALUE: \$13,338.00 VALUE AT JUDGMENT: \$15,841.00

| | ,,- | | |
|---------------------|---------------------------------|---------------------------------|----------------------------|
| Entity Name | Judgment Amount Due Each Entity | Percentage To Be Received | Amount You Will Receive |
| La Joya I.S.D. | \$6,430.40 | 56% | \$9,934.96 |
| City of Penitas | \$1,508.50 | 13% | \$2,306.33 |
| South Texas I.S.D. | \$186.18 | 2% | \$354.82 |
| South Texas College | \$674.17 | 6% | \$1,064.46 |
| Hidalgo County | \$2,703.93 | 23% | \$4,080.43 |

COMMENTS: PLEASE APPLY PROCEEDS PURSUANT TO TEXAS PROPERTY TAX CODE SECTION 34.06 (B) - (E). JUDGMENT YEARS ARE TO BE PAID BEFORE POST JUDGMENT YEARS. ANY REMAINING BALANCE SHOULD BE REMOVED.

BIDDER: Arthur V. Torres, 1000 E. Vermont Avenue, Apt. 1106, McAllen, TX 78503





STYLE OF CASE: T-1782-11-J; HIDALGO COUNTY, HIDALGO COUNTY DRAINAGE DISTRICT #1 AND LA JOYA I.S.D VS HECTOR HERNANDEZ, ET AL

LEGAL DESCRIPTION: Lot 126, Silverado West Subdivision, Being A Resubdivision Out Of Tract 384, Los Ejidos De Reynosa Viejo Grant, Hidalgo County, Texas, According To The Map Or Plat Thereof Recorded In Volume 26, Page 90, Map Records, Hidalgo County, Texas. S3567-00-000-0126-00

PROPERTY LOCATION: 7603 WAGON TRAIL DRIVE

JUDGMENT DATE: May 7, 2015 DATE OF TAX SALE: March 1, 2016

YEARS IN JUDGMENT: 1993-2014 SHERIFF'S DEED RECORDED: April 26, 2016

AMOUNT OF JUDGMENT: \$20,374.23 DATE OF TAX RESALE: June 7, 2016

COSTS OF SALE: \$2,264.00

AMOUNT OF BID: \$15,500.00

CURRENT APPRAISED VALUE: \$29,106.00 VALUE AT JUDGMENT: \$26,681.00

| Entity Name | Judgment Amount Due Each Entity | Percentage To Be Received | Amount You Will Receive |
|--------------------------------|------------------------------------|---------------------------------|----------------------------|
| La Joya I.S.D. | \$13,589.85 | 67% | \$8,868.12 |
| South Texas I.S.D. | \$378.70 | 1% | \$132.36 |
| South Texas College | \$1,057.68 | 5% | \$661.80 |
| Hidalgo County | \$4,795.84 | 24% | \$3,176.64 |
| Hidalgo Co. Drain. Dist. No. 1 | \$552.16 | 3% | \$397.08 |

COMMENTS: PLEASE APPLY PROCEEDS PURSUANT TO TEXAS PROPERTY TAX CODE SECTION 34.06 (B) - (E). JUDGMENT YEARS ARE TO BE PAID BEFORE POST JUDGMENT YEARS. ANY REMAINING BALANCE SHOULD BE REMOVED.

BIDDER: Sylvia Hernandez, 504 Melos Lane, Mission, TX 78574





STYLE OF CASE: T-1766-09-F; HIDALGO COUNTY, HIDALGO COUNTY DRAINAGE DISTRICT # 01, HIDALGO COUNTY ROAD DISTRICT # 05 AND LA JOYA I.S.D. VS THELMA C. CARDENAS

LEGAL DESCRIPTION: All Of Lot Eight (8), 3 Diamonds Subdivision Unit No. 1, Hidalgo County, Texas, According To The Map Or Plat Thereof Recorded In The Office Of The County Clerk Of Hidalgo County, Texas, And More Particularly Described In That Deed Dated February 27, 2002 From 3 Diamonds Corporation, A Texas Corporation To Thelma C. Cardenas And Adelita Longoria, Recorded In Document No. 1072108, Official Records, Hidalgo County, Texas.

T4530-01-000-0008-00

PROPERTY LOCATION: DIAMOND AVENUE

JUDGMENT DATE: Sept. 12, 2014 DATE OF TAX SALE: March 1, 2016

YEARS IN JUDGMENT: 1993-2012 SHERIFF'S DEED RECORDED: April 26, 2016

AMOUNT OF JUDGMENT: \$22,634.76 DATE OF TAX RESALE: June 7, 2016

COSTS OF SALE: \$1,288.00

AMOUNT OF BID: \$20,000.00

| CURRENT APPRAISED VALUE: \$24 | ,248.00 | VALUE AT JUDGM | IENT: \$24,248.00 |
|--------------------------------|---------------------------------|---------------------------------|----------------------------|
| Entity Name | Judgment Amount Due Each Entity | Percentage To Be Received | Amount You Will Receive |
| La Joya I.S.D. | \$15,415.77 | 68% | \$12,724.16 |
| South Texas I.S.D. | \$388.95 | 2% | \$374.24 |
| South Texas College | \$1,218.58 | 5% | \$935.60 |
| Hidalgo County | \$5,108.77 | 23% | \$4,303.76 |
| Hidalgo Co. Drain. Dist. No. 1 | \$457.22 | 2% | \$374.24 |
| Hidalgo Co. Road Dist. No. 5 | \$45.47 | 0% | \$0.00 |

COMMENTS: PLEASE APPLY PROCEEDS PURSUANT TO TEXAS PROPERTY TAX CODE SECTION 34.06 (B) - (E). JUDGMENT YEARS ARE TO BE PAID BEFORE POST JUDGMENT YEARS. ANY REMAINING BALANCE SHOULD BE REMOVED.

BIDDER: Tax Ranch LLC, 3910 W. Freddy Gonzalez, Edinburg, TX 78539





STYLE OF CASE: T-1675-12-C; LA JOYA INDEPENDENT SCHOOL DISTRICT AND SOUTH TEXAS COLLEGE VS JOAQUIN LOPEZ, JR.

LEGAL DESCRIPTION: Tract 158 Of Share 31, Los Ejidos De Reynosa Viejo Grant, Hidalgo County, Texas, According To The Map Or Plat Thereof Recorded In Volume 7, Page 5, Map Records Of Hidalgo County, Texas And Carried On The Tax Roll As .66 Of An Acre, More Or Less, Lot 158, Los Ejidos De Reynosa, Hidalgo County, Texas.

L6050-00-000-0158-00

PROPERTY LOCATION: W MILITARY ROAD

JUDGMENT DATE: March 12, 2015 DATE OF TAX SALE: July 7, 2015

YEARS IN JUDGMENT: 1974-2014 SHERIFF'S DEED RECORDED: Sept. 9, 2015

DATE OF TAX RESALE: June 7, 2016 AMOUNT OF JUDGMENT: \$14,919.11

COSTS OF SALE: \$1,835.00

AMOUNT OF BID: \$7,000.00

| CURRENT APPRAISED VALUE: \$14 | ,488.00 V | VALUE AT JUDGM | ENT: \$14,506.00 |
|--------------------------------|------------------------------------|---------------------------------|----------------------------|
| Entity Name | Judgment Amount Due Each Entity | Percentage To Be Received | Amount You Will Receive |
| La Joya I.S.D. | \$10,018.41 | 67% | \$3,460.55 |
| South Texas I.S.D. | \$275.03 | 2% | \$103.30 |
| South Texas College | \$818.17 | 5% | \$258.25 |
| Hidalgo County | \$3,470.19 | 23% | \$1,187.95 |
| Hidalgo Co. Drain. Dist. No. 1 | \$337.31 | 3% | \$154.95 |

COMMENTS: PLEASE APPLY PROCEEDS PURSUANT TO TEXAS PROPERTY TAX CODE SECTION 34.06 (B) - (E). JUDGMENT YEARS ARE TO BE PAID BEFORE POST JUDGMENT YEARS. ANY REMAINING BALANCE SHOULD BE REMOVED.

BIDDER: James P. Atkins, 2408 Kiwi Avenue, McAllen, TX 78504





STYLE OF CASE: T-1659-08-G; HIDALGO COUNTY AND LA JOYA INDEPENDENT SCHOOL DISTRICT VS LIDIA ARELLANO, ET AL

LEGAL DESCRIPTION: Lot 9, Colonia San Miguel, Hidalgo County, Texas, And Being More Particularly Described In Clerk's File Number 1637518, Official Records, Hidalgo County, Texas.

C7670-00-000-0009-00

PROPERTY LOCATION: 209 OBREGON AVENUE

JUDGMENT DATE: Jan. 23, 2015 DATE OF TAX SALE: Feb. 2, 2016

YEARS IN JUDGMENT: 1989-2013 SHERIFF'S DEED RECORDED: March 2, 2016

AMOUNT OF JUDGMENT: \$51,068.30 DATE OF TAX RESALE: June 7, 2016

COSTS OF SALE: \$2,874.00

AMOUNT OF BID: \$12,000.00

CURRENT APPRAISED VALUE: \$57,086.00 VALUE AT JUDGMENT: \$50,687.00

| Entity Name | Judgment Amount Due Each Entity | Percentage To Be Received | Amount You Will Receive |
|---------------------|---------------------------------|---------------------------------|----------------------------|
| La Joya I.S.D. | \$29,870.27 | 58% | \$5,293.08 |
| City of Sullivan | \$4,192.82 | 8% | \$730.08 |
| South Texas I.S.D. | \$1,127.45 | 2% | \$182.52 |
| South Texas College | \$1,516.81 | 3% | \$273.78 |
| Hidalgo County | \$14,360.95 | 29% | \$2,646.54 |

COMMENTS: PLEASE APPLY PROCEEDS PURSUANT TO TEXAS PROPERTY TAX CODE SECTION 34.06 (B) - (E). JUDGMENT YEARS ARE TO BE PAID BEFORE POST JUDGMENT YEARS. ANY REMAINING BALANCE SHOULD BE REMOVED.

BIDDER: Valley Real Estate Inv., 3409 Mockingbird Ave, Pharr, TX 78577





STYLE OF CASE: T-686-08-A; CITY OF PALMVIEW AND SOUTH TEXAS COLLEGE VS MARIA ROSA MATA

LEGAL DESCRIPTION: Lot 6, Valle Bella Subdivision, Hidalgo County, Texas, According To The Map Or Plat Thereof, Recorded In Volume 22, Page 15, Map Records Of Hidalgo County, Texas.

V0565-00-000-0006-00

PROPERTY LOCATION: 2903 VALLE BELLA DRIVE

JUDGMENT DATE: Aug. 20, 2015

DATE OF TAX SALE: Nov. 3, 2015

YEARS IN JUDGMENT: 1994-2014 SHERIFF'S DEED RECORDED: Dec. 21, 2015

AMOUNT OF JUDGMENT: \$7,020.14 DATE OF TAX RESALE: June 7, 2016

COSTS OF SALE: \$1,773.00


AMOUNT OF BID: \$5,700.00

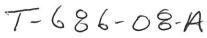
CURRENT APPRAISED VALUE: \$8,750.00 VALUE AT JUDGMENT: \$8,750.00

| Entity Name | Judgment Amount Due Each Entity | Percentage To Be Received | Amount You Will Receive |
|--------------------------------|------------------------------------|---------------------------------|----------------------------|
| La Joya I.S.D. | \$3,563.25 | 51% | \$2,002.77 |
| City of Palmview | \$1,129.52 | 16% | \$628.32 |
| South Texas I.S.D. | \$127.65 | 2% | \$78.54 |
| South Texas College | \$372.76 | 5% | \$196.35 |
| Hidalgo County | \$1,629.80 | 23% | \$903.21 |
| Hidalgo Co. Drain. Dist. No. 1 | \$179.99 | 3% | \$117.81 |
| Hidalgo Co. Road Dist. No. 5 | \$17.17 | 0% | \$0.00 |

COMMENTS: PLEASE APPLY PROCEEDS PURSUANT TO TEXAS PROPERTY TAX CODE SECTION 34.06 (B) - (E). JUDGMENT YEARS ARE TO BE PAID BEFORE POST JUDGMENT YEARS. ANY REMAINING BALANCE SHOULD BE REMOVED.

BIDDER: Juan C. Rincon, 8021 Brushline Road, Mission, TX 78574







STYLE OF CASE: T-675-11-C; HIDALGO COUNTY, HIDALGO COUNTY DRAINAGE DISTRICT # 1 AND LA JOYA I.S.D. VS ARNOLDO PENA, ET AL

LEGAL DESCRIPTION: Lot 29, Block 6, Texan Gardens, Hidalgo County, Texas, According To The Map Or Plat Thereof Recorded In The Office Of The County Clerk Of Hidalgo County, Texas, And Being More Particularly Described In That Warranty Deed With Vendor's Lien Recorded On March 29, 2004, Document Number 1314886, Official Records, Hidalgo County, Texas, And Carried On The Tax Rolls As Texan Gardens Lot 29 Block 6 10.00ac.

T2200-00-006-0029-00

PROPERTY LOCATION: TEXAN ROAD

JUDGMENT DATE: March 29, 2012 DATE OF TAX SALE: Dec. 2, 2014

YEARS IN JUDGMENT: 1997-2011 SHERIFF'S DEED RECORDED: Dec. 15, 2014

AMOUNT OF JUDGMENT: \$25,402.25 DATE OF TAX RESALE: June 7, 2016

COSTS OF SALE: \$897.32

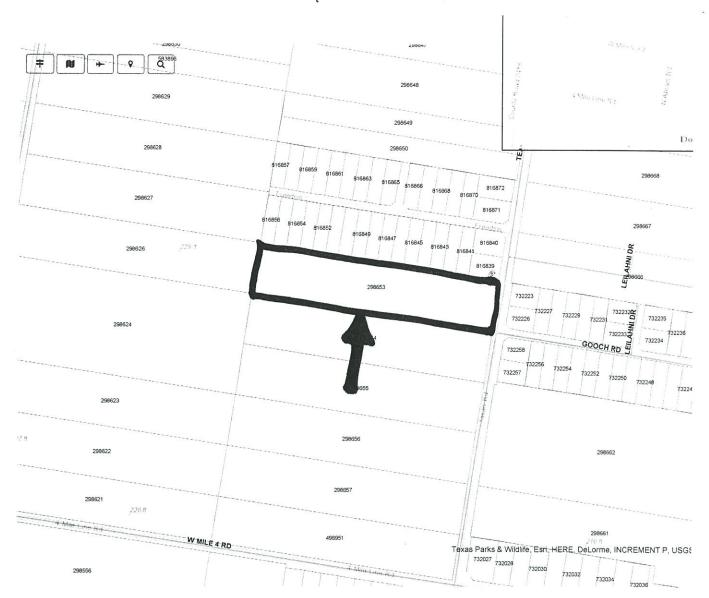
AMOUNT OF BID: \$20,000.00

| Current Appraised Value: \$18,000.00 | | VALUE AT JUDGMENT: \$80,750.00 | |
|--------------------------------------|---------------------------------|---------------------------------|----------------------------|
| Entity Name | Judgment Amount Due Each Entity | Percentage To Be Received | Amount You Will Receive |
| La Joya I.S.D. | \$11,501.69 | 45% | \$8,596.21 |
| South Texas I.S.D. | \$374.71 | 1% | \$191.03 |
| South Texas College | \$1,253.56 | 5% | \$955.13 |
| Hidalgo County | \$4,471.25 | 18% | \$3,438.48 |
| Hidalgo Co. Drain. Dist. No. 1 | \$459.52 | 2% | \$382.05 |
| Hidalgo Co. Irrig. Dist. No. 16 | \$7,341.52 | 29% | \$5,539.78 |

COMMENTS: PLEASE APPLY PROCEEDS PURSUANT TO TEXAS PROPERTY TAX CODE SECTION 34.06 (B) - (E). JUDGMENT YEARS ARE TO BE PAID BEFORE POST JUDGMENT YEARS. ANY REMAINING BALANCE SHOULD BE REMOVED.

BIDDER: Tax Ranch LLC, 3910 W. Freddy Gonzalez, Edinburg, TX 78539





100m 400ft

STYLE OF CASE: T-0260-13-B; HIDALGO COUNTY AND LA JOYA INDEPENDENT SCHOOL DISTRICT VS MIGUEL A. VILLARREAL MONTANES

LEGAL DESCRIPTION: A Tract Of Land Out Of Lot 6 Of A Resubdivision Of Tracts 244 And 250 Of The Partition Of Porciones 38, 39 And 40, Hidalgo County, And Further Described By The Metes And Bounds In That Warranty Deed Recorded In Volume 1462, Pages 324 & 325 Of The Deed Records Of Hidalgo County, Texas On November 5, 1975 Subject To An Access Easement Across The South 20 Feet Thereof.

10038-00-000-0244-57

PROPERTY LOCATION: BENAVIDES STREET

JUDGMENT DATE: Aug. 12, 2014 DATE OF TAX SALE: Aug. 4, 2015

YEARS IN JUDGMENT: 1992-2013 SHERIFF'S DEED RECORDED: Sept. 18, 2015

AMOUNT OF JUDGMENT: \$28,860.06 DATE OF TAX RESALE: June 7, 2016

COSTS OF SALE: \$2,619.62


AMOUNT OF BID: \$3,000.00

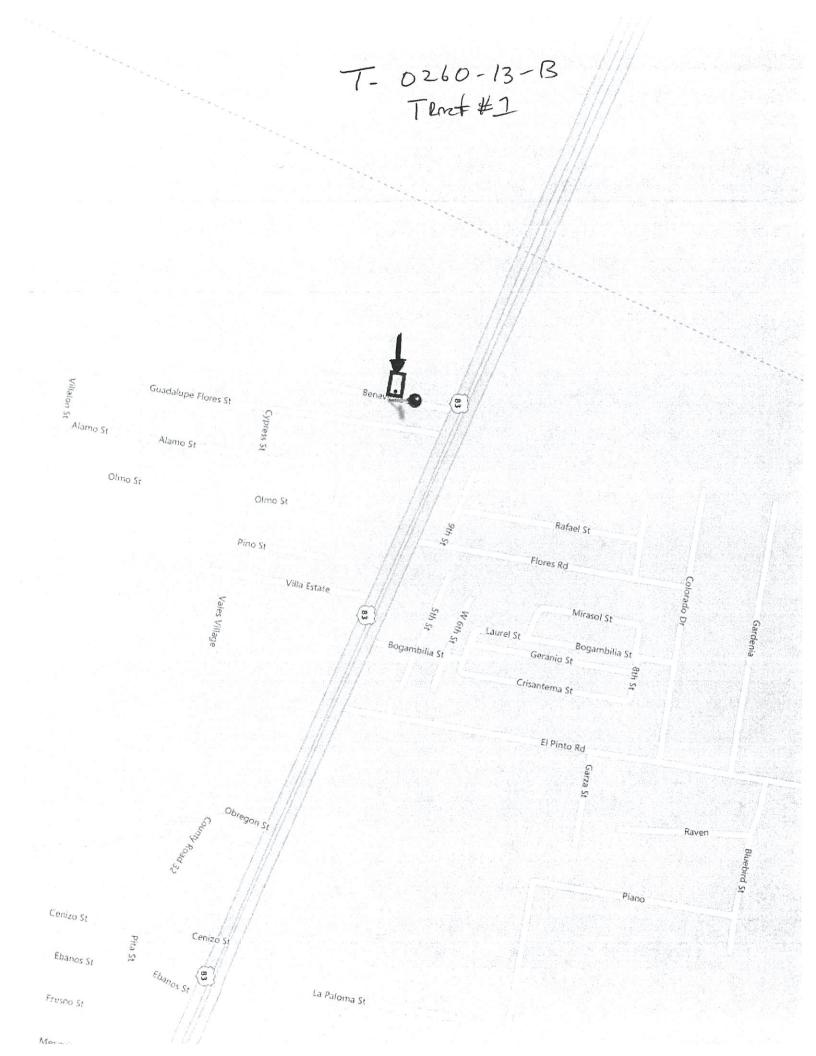
CURRENT APPRAISED VALUE: \$17,534.00 VALUE AT JUDGMENT: \$20,732.00

| Entity Name | Judgment Amount Due Each Entity | Percentage To Be Received | Amount You Will Receive |
|----------------------------|------------------------------------|---------------------------------|----------------------------|
| La Joya I.S.D. | \$18,421.48 | 64% | \$243.44 |
| City of Sullivan | \$1,843.30 | 6% | \$22.82 |
| South Texas I.S.D. | \$521.29 | 2% | \$7.61 |
| South Texas College | \$1,381.28 | 5% | \$19.02 |
| Hidalgo County | \$6,692.71 | 23% | \$87.49 |

COMMENTS: PLEASE APPLY PROCEEDS PURSUANT TO TEXAS PROPERTY TAX CODE SECTION 34.06 (B) - (E). JUDGMENT YEARS ARE TO BE PAID BEFORE POST JUDGMENT YEARS. ANY REMAINING BALANCE SHOULD BE REMOVED.

BIDDER: Tax Ranch LLC, 3910 W. Freddy Gonzalez, Edinburg, TX 78539





STYLE OF CASE: T-0260-13-B; HIDALGO COUNTY AND LA JOYA INDEPENDENT SCHOOL DISTRICT VS MIGUEL A. VILLARREAL MONTANES

LEGAL DESCRIPTION: A Tract Of Land Out Of Lot 6 Of A Resubdivision Of Tracts 244 And 250 Of The Partition Of Porciones 38, 39 And 40, Hidalgo County, And Further Described By The Metes And Bounds In That Warranty Deed Recorded On August 3, 1993, Document Number 336140, Official Records Of Hidalgo County, Texas, Including The Access Easement Described Therein.

10038-00-000-0244-58

PROPERTY LOCATION: BENAVIDES STREET

JUDGMENT DATE: Aug. 12, 2014

DATE OF TAX SALE: Aug. 4, 2015

YEARS IN JUDGMENT: 1992-2013

SHERIFF'S DEED RECORDED: Sept. 18, 2015

AMOUNT OF JUDGMENT: \$9,542.71

DATE OF TAX RESALE: June 7, 2016

COSTS OF SALE: \$2,619.62

AMOUNT OF BID: \$500.00

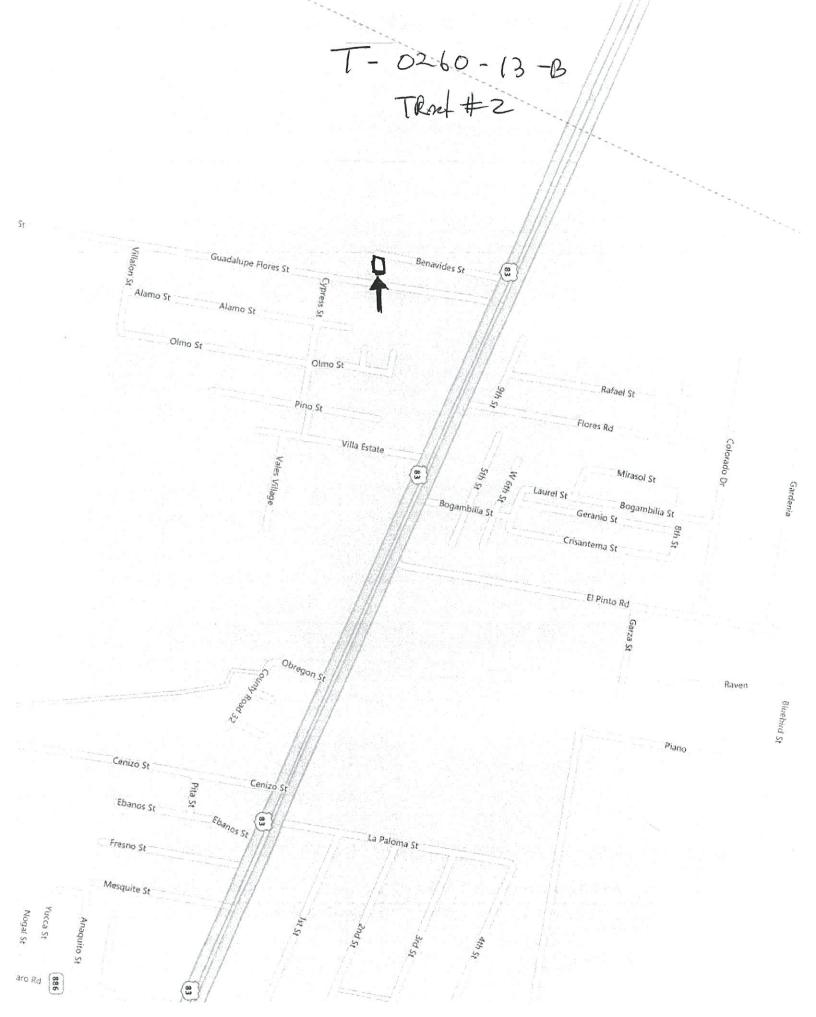
CURRENT APPRAISED VALUE: \$12,024.00 VALUE AT JUDGMENT: \$12,948.00

| Entity Name | Judgment Amount Due Each Entity | Percentage To Be Received | Amount You Will Receive |
|---------------------|------------------------------------|---------------------------------|----------------------------|
| La Joya I.S.D. | \$4,484.41 | 47% | \$0.00 |
| City of Sullivan | \$1,031.23 | 11% | \$0.00 |
| South Texas I.S.D. | \$242.55 | 2% | \$0.00 |
| South Texas College | \$672.13 | 7% | \$0.00 |
| Hidalgo County | \$3,112.39 | 33% | \$0.00 |

COMMENTS: PLEASE APPLY PROCEEDS PURSUANT TO TEXAS PROPERTY TAX CODE SECTION 34.06 (B) - (E). JUDGMENT YEARS ARE TO BE PAID BEFORE POST JUDGMENT YEARS. ANY REMAINING BALANCE SHOULD BE REMOVED.

BIDDER: Tax Ranch LLC, 3910 W. Freddy Gonzalez, Edinburg, TX 78539





STYLE OF CASE: T-047-04-B; LA JOYA INDEPENDENT SCHOOL DISTRICT AND SOUTH TEXAS COLLEGE VS GREGORIO DE LA ROSA (DECEASED)

LEGAL DESCRIPTION: 5.00 Acres, More Or Less, Being All Of Tract No. 70, Out Of Share No. 158, Los Ejidos De Reynosa Viejo Grant, Hidalgo County, Texas, According To The Decree Of Partition Issued In Cause No. 5000 Filed In The 92nd District Court, Hidalgo County, Texas, Said Decree Partition Filed In Volume Dated January 23, 1935, And Described In Final Decree Styled Ramon Vela Etal Vs. American Rio Grande Land And Irrigation Company Etal, Recorded In Volume 408, Page 8, Deed Records Of Hidalgo County, Texas And More Particularly Described In The Map Or Plat Records Recorded In The County Clerk's Records In Volume 7, Pages 5-8, Map Records, Hidalgo County, Texas.

L6050-00-000-0070-00

PROPERTY LOCATION: CHIHUAHUA

JUDGMENT DATE: Oct. 21, 2015 DATE OF TAX SALE: March 1, 2016

YEARS IN JUDGMENT: 1983-2014 SHERIFF'S DEED RECORDED: April 25, 2016

AMOUNT OF JUDGMENT: \$30,614.72 DATE OF TAX RESALE: June 7, 2016

COSTS OF SALE: \$2,372.00

AMOUNT OF BID: \$20,000.00

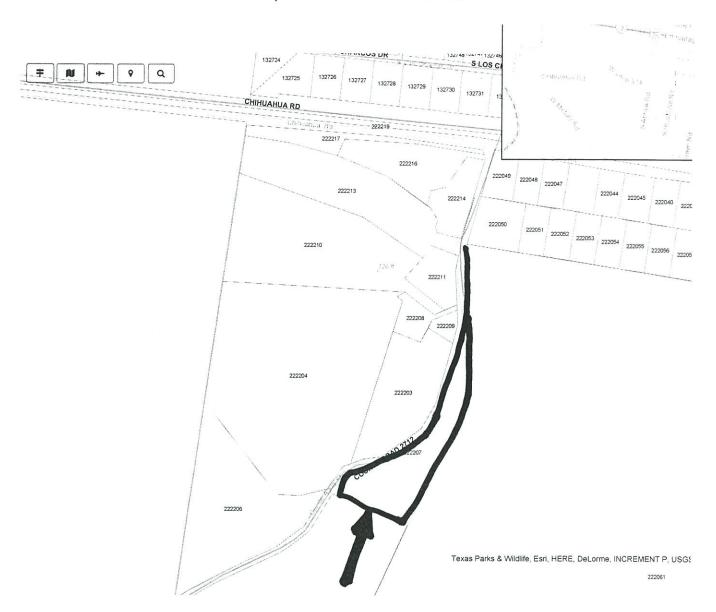
CURRENT APPRAISED VALUE: \$22,500.00 VALUE AT JUDGMENT: \$34,922.00

| - CONTROL VILLE - 422,000.00 | | TRECE IN GODGIN | В 1, 222.00 |
|--------------------------------|---------------------------------|---------------------------------|----------------------------|
| Entity Name | Judgment Amount Due Each Entity | Percentage To Be Received | Amount You Will Receive |
| La Joya I.S.D. | \$20,384.92 | 66% | \$11,634.48 |
| South Texas I.S.D. | \$608.93 | 2% | \$352.56 |
| South Texas College | \$1,180.36 | 4% | \$705.12 |
| Hidalgo County | \$7,056.93 | 23% | \$4,054.44 |
| Hidalgo Co. Drain. Dist. No. 1 | \$1,383.58 | 5% | \$881.40 |

COMMENTS: PLEASE APPLY PROCEEDS PURSUANT TO TEXAS PROPERTY TAX CODE SECTION 34.06 (B) - (E). JUDGMENT YEARS ARE TO BE PAID BEFORE POST JUDGMENT YEARS. ANY REMAINING BALANCE SHOULD BE REMOVED.

BIDDER: Tax Ranch LLC, 3910 W. Freddy Gonzalez, Edinburg, TX 78539





STYLE OF CASE: T-1222-10-I; LA VILLA INDEPENDENT SCHOOL DISTRICT AND SOUTH TEXAS COLLEGE VS EVARISTO CONTRERAS, ET AL

LEGAL DESCRIPTION: 2.575 Acres, More Or Less, Situated In The San Jose Tract, Hidalgo County, Texas, As Described In Share 23 In Partition Judgment Dated September 19, 1921, From Gumeuindo C. Solis Et Al To Esteban Cano Et Al, In Volume 133, Page 539, Deed Records Of Hidalgo County, Texas.

J1200-01-023-0000-00

PROPERTY LOCATION: SAN JOSE ROAD

JUDGMENT DATE: Oct. 22, 2013 DATE OF TAX SALE: March 7, 2015

YEARS IN JUDGMENT: 1998-2012 SHERIFF'S DEED RECORDED: June 3, 2015

AMOUNT OF JUDGMENT: \$17,578.46 DATE OF TAX RESALE: June 7, 2016

COSTS OF SALE: \$2,196.00

AMOUNT OF BID: \$16,000.00

| CURRENT APPRAISED VALUE: \$23,178.00 | | VALUE AT JUDGMENT: \$23,178.00 | |
|--------------------------------------|------------------------------------|---------------------------------------|----------------------------|
| Entity Name | Judgment Amount Due Each Entity | Percentage To Be Received | Amount You Will Receive |
| La Villa I.S.D. | \$11,169.40 | 64% | \$8,834.56 |
| South Texas I.S.D. | \$332.90 | 2% | \$276.08 |
| South Texas College | \$1,085.43 | 6% | \$828.24 |
| Hidalgo County | \$4,356.85 | 25% | \$3,451.00 |
| Hidalgo Co. Drain. Dist. No. 1 | \$411.63 | 2% | \$276.08 |
| Hidalgo Co. E. S. D. No. 2 | \$222.25 | 1% | \$138.04 |

COMMENTS: PLEASE APPLY PROCEEDS PURSUANT TO TEXAS PROPERTY TAX CODE SECTION 34.06 (B) - (E). JUDGMENT YEARS ARE TO BE PAID BEFORE POST JUDGMENT YEARS. ANY REMAINING BALANCE SHOULD BE REMOVED.



STYLE OF CASE: T-0234-14-D; LA VILLA INDEPENDENT SCHOOL DISTRICT, CITY OF LA VILLA AND SOUTH TEXAS COLLEGE VS R Y LIVESTOCK INC., ET AL

LEGAL DESCRIPTION: Lot 17, Block 34, La Villa Original Townsite, Hidalgo County, Texas, According To The Map Or Plat Thereof Recorded In Volume 4, Page 21, Map Records, Hidalgo County, Texas.

L2050-00-034-0017-00

PROPERTY LOCATION: N MIKE CHAPA

JUDGMENT DATE: 01/12/2016 **DATE OF TAX SALE:** May 3, 2016

YEARS IN JUDGMENT: 1996-2014 SHERIFF'S DEED RECORDED: N/A

AMOUNT OF JUDGMENT: \$65,359.47 DATE OF TAX RESALE: June 7, 2016

COSTS OF SALE: \$588.00

AMOUNT OF BID: \$13,000.00

CURRENT APPRAISED VALUE: \$37,158.00 VALUE AT JUDGMENT: \$26,260.00

| Entity Name | Judgment Amount Due Each Entity | Percentage To Be Received | Amount You Will Receive |
|--------------------------------|------------------------------------|---------------------------------|----------------------------|
| La Villa I.S.D. | \$31,957.28 | 49% | \$6,081.88 |
| City of La Villa | \$17,203.19 | 26% | \$3,227.12 |
| South Texas I.S.D. | \$878.58 | 2% | \$248.24 |
| South Texas College | \$2,346.42 | 4% | \$496.48 |
| Hidalgo County | \$11,201.87 | 16% | \$1,985.92 |
| Hidalgo Co. Drain. Dist. No. 1 | \$1,139.67 | 2% | \$248.24 |
| Hidalgo Co. E. S. D. No. 2 | \$632.46 | 1% | \$124.12 |

COMMENTS: PLEASE APPLY PROCEEDS PURSUANT TO TEXAS PROPERTY TAX CODE SECTION 34.06 (B) - (E). JUDGMENT YEARS ARE TO BE PAID BEFORE POST JUDGMENT YEARS. ANY REMAINING BALANCE SHOULD BE REMOVED.



T-0234-14-A



STYLE OF CASE: T-0222-13-F; LA VILLA INDEPENDENT SCHOOL DISTRICT, CITY OF LA VILLA AND SOUTH TEXAS COLLEGE VS HERESA MARTINEZ, (DECEASED)

LEGAL DESCRIPTION: Lots 6 And 7, Block 30, Original Townsite To The City Of La Villa, Hidalgo County, Texas, As Described In Volume 1630, Page 830, Deed Records Of Hidalgo County, Texas.

L2050-00-030-0006-00

PROPERTY LOCATION: E. 6TH STREET

JUDGMENT DATE: Feb 28, 2014 DATE OF TAX SALE: Sept. 2, 2014

YEARS IN JUDGMENT: 2002-2013 SHERIFF'S DEED RECORDED: Nov. 12, 2014

AMOUNT OF JUDGMENT: \$11,476.16 DATE OF TAX RESALE: June 7, 2016


COSTS OF SALE: \$1,834.00

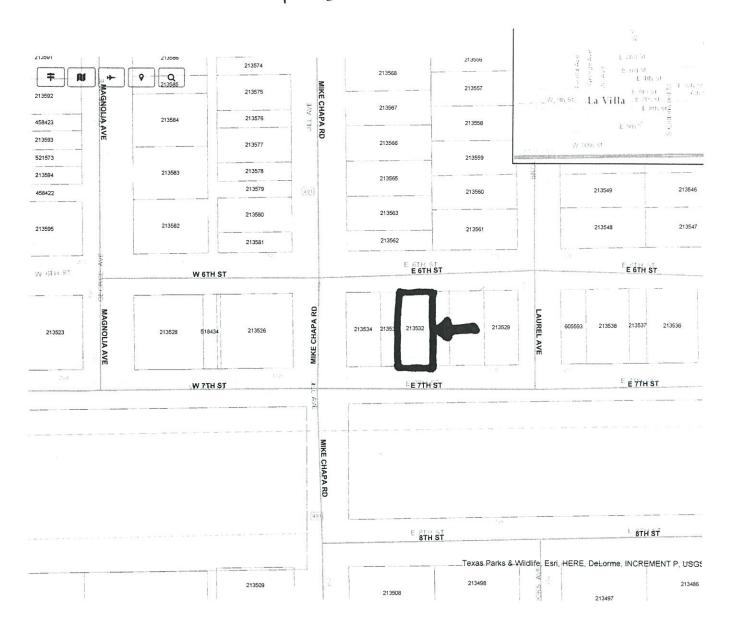
AMOUNT OF BID: \$10,000.00

CURRENT APPRAISED VALUE: \$19,410.00 VALUE AT JUDGMENT: \$22,732.00

| Entity Name | Judgment Amount Due Each Entity | Percentage To Be Received | Amount You Will Receive |
|--------------------------------|---------------------------------|---------------------------------|----------------------------|
| La Villa I.S.D. | \$4,927.74 | 43% | \$3,511.38 |
| City of La Villa | \$2,826.29 | 25% | \$2,041.50 |
| South Texas I.S.D. | \$168.30 | 1% | \$81.66 |
| South Texas College | \$556.84 | 5% | \$408.30 |
| Hidalgo County | \$2,605.68 | 23% | \$1,878.18 |
| Hidalgo Co. Drain. Dist. No. 1 | \$261.90 | 2% | \$163.32 |
| Hidalgo Co. E. S. D. No. 2 | \$129.41 | 1% | \$81.66 |

COMMENTS: PLEASE APPLY PROCEEDS PURSUANT TO TEXAS PROPERTY TAX CODE SECTION 34.06 (B) - (E). JUDGMENT YEARS ARE TO BE PAID BEFORE POST JUDGMENT YEARS. ANY REMAINING BALANCE SHOULD BE REMOVED.





STYLE OF CASE: T-919-09-E; LA VILLA INDEPENDENT SCHOOL DISTRICT, CITY OF LA VILLA AND SOUTH TEXAS COLLEGE VS LUZ RIVERA (DECEASED)

LEGAL DESCRIPTION: Lots 18 And 19, Block 33, Original Townsite Addition, An Addition To The City Of La Villa, Hidalgo County, Texas, As Described In Volume 521, Page 495, Deed Records Of Hidalgo County, Texas.

L2050-00-033-0018-00

PROPERTY LOCATION: N MIKE CHAPA

JUDGMENT DATE: March 3, 2015

DATE OF TAX SALE: Aug. 4, 2015

YEARS IN JUDGMENT: 1987-2014 SHERIFF'S DEED RECORDED: Sept. 9, 2015

AMOUNT OF JUDGMENT: \$16,729.29 DATE OF TAX RESALE: June 7, 2016


COSTS OF SALE: \$3,228.00

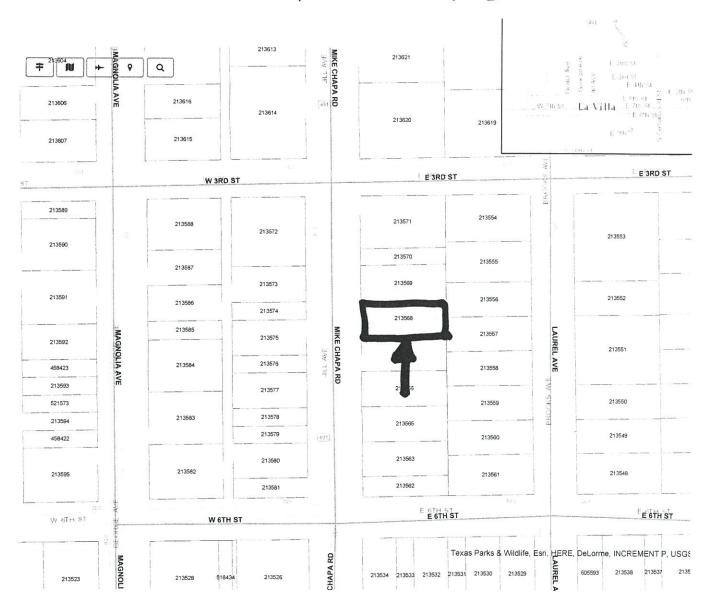
AMOUNT OF BID: \$6,500.00

CURRENT APPRAISED VALUE: \$11,250.00 VALUE AT JUDGMENT: \$11,250.00

| Entity Name | Judgment Amount Due Each Entity | Percentage To Be Received | Amount You Will Receive |
|--------------------------------|------------------------------------|---------------------------------|----------------------------|
| La Villa I.S.D. | \$7,935.23 | 48% | \$1,570.56 |
| City of La Villa | \$4,544.34 | 27% | \$883.44 |
| South Texas I.S.D. | \$234.48 | 1% | \$32.72 |
| South Texas College | \$528.57 | 3% | \$98.16 |
| Hidalgo County | \$2,853.38 | 17% | \$556.24 |
| Hidalgo Co. Drain. Dist. No. 1 | \$464.82 | 3% | \$98.16 |
| Hidalgo Co. E. S. D. No. 2 | \$168.47 | 1% | \$32.72 |

COMMENTS: PLEASE APPLY PROCEEDS PURSUANT TO TEXAS PROPERTY TAX CODE SECTION 34.06 (B) - (E). JUDGMENT YEARS ARE TO BE PAID BEFORE POST JUDGMENT YEARS. ANY REMAINING BALANCE SHOULD BE REMOVED.





STYLE OF CASE: T-530-05-H; LA VILLA INDEPENDENT SCHOOL DISTRICT, CITY OF LA VILLA AND SOUTH TEXAS COLLEGE VS MARCELO REYNA, JR.

LEGAL DESCRIPTION: The West 50 Feet Of The East 100 Feet Of Lot 9, Block 1, East Side Addition, An Addition To The Town Of La Villa, Hidalgo County, Texas, According To The Map Or Plat Thereof, Recorded In Volume 8, Page 21, Map Records Of Hidalgo County, Texas. E1400-00-001-0009-02

PROPERTY LOCATION: E 5TH STREET

JUDGMENT DATE: Aug. 8, 2006 DATE OF TAX SALE: Nov. 6, 2007

YEARS IN JUDGMENT: 1999-2004 SHERIFF'S DEED RECORDED: Jan. 31, 2008

AMOUNT OF JUDGMENT: \$14,802.55 DATE OF TAX RESALE: June 7, 2016

COSTS OF SALE: \$1,933.00


AMOUNT OF BID: \$7,500.00

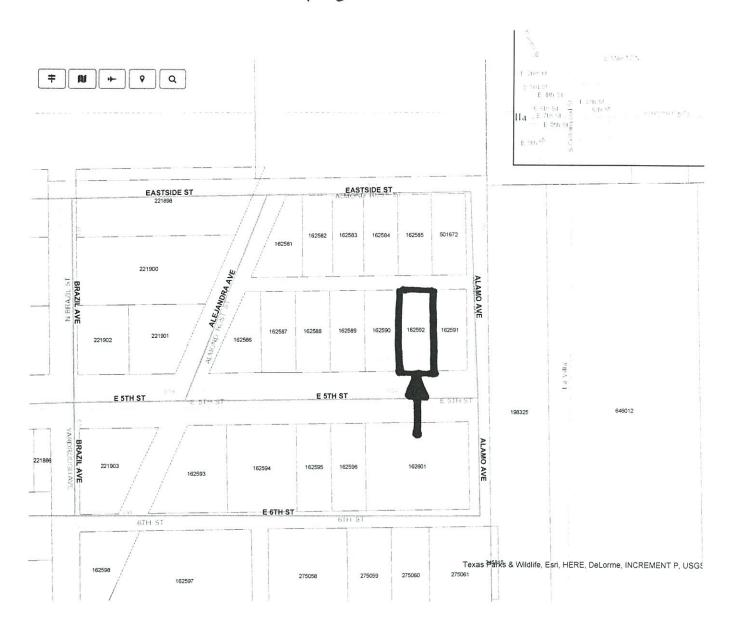
CURRENT APPRAISED VALUE: \$18,444.00 VALUE AT JUDGMENT: \$42,541.00

| Entity Name | Judgment Amount Due Each Entity | Percentage To Be Received | Amount You Will Receive |
|--------------------------------|------------------------------------|---------------------------------|----------------------------|
| La Villa I.S.D. | \$7,350.42 | 50% | \$2,783.50 |
| City of La Villa | \$3,705.44 | 25% | \$1,391.75 |
| South Texas I.S.D. | \$180.99 | 1% | \$55.67 |
| South Texas College | \$638.03 | 4% | \$222.68 |
| Hidalgo County | \$2,602.23 | 18% | \$1,002.06 |
| Hidalgo Co. Drain. Dist. No. 1 | \$198.91 | 1% | \$55.67 |
| Hidalgo Co. E. S. D. No. 2 | \$126.53 | 1% | \$55.67 |

COMMENTS: PLEASE APPLY PROCEEDS PURSUANT TO TEXAS PROPERTY TAX CODE SECTION 34.06 (B) - (E). JUDGMENT YEARS ARE TO BE PAID BEFORE POST JUDGMENT YEARS. ANY REMAINING BALANCE SHOULD BE REMOVED.

BIDDER: Crystal Creek Partners, 28323 Meadow Falls, Magnolia, TX 77355





STYLE OF CASE: T-041-07-E; LA VILLA INDEPENDENT SCHOOL DISTRICT, CITY OF LA VILLA AND SOUTH TEXAS COLLEGE VS MARIA DE JESUS DE LEON (DECEASED)

LEGAL DESCRIPTION: Lots 7 And 8, Block 51, Original Townsite Addition, City Of La Villa, Hidalgo County, Texas, As Described In Clerk's File #436808, Deed Records Of Hidalgo County, Texas.

L2050-00-051-0007-00

PROPERTY LOCATION: GUMWOOD AND 2ND STREET

JUDGMENT DATE: Oct. 27, 2009 DATE OF TAX SALE: Feb. 10, 2010

YEARS IN JUDGMENT: 1994-2008 SHERIFF'S DEED RECORDED: March 26, 2010

AMOUNT OF JUDGMENT: \$10,545.81 DATE OF TAX RESALE: June 7, 2016

COSTS OF SALE: \$2,175.00

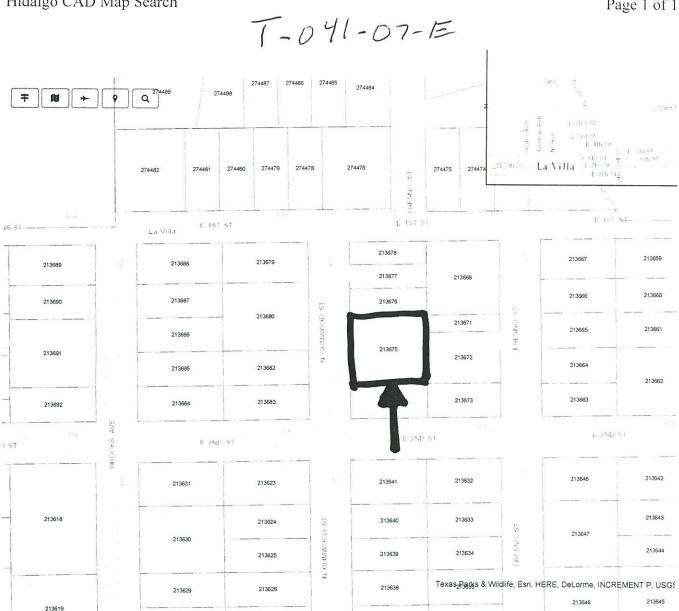
AMOUNT OF BID: \$9,500.00

CURRENT APPRAISED VALUE: \$17,820.00 VALUE AT JUDGMENT: \$10,780.00

| Entity Name | Judgment Amount Due Each Entity | Percentage To Be Received | Amount You Will Receive |
|--------------------------------|------------------------------------|---------------------------------|----------------------------|
| La Villa I.S.D. | \$5,811.02 | 56% | \$4,102.00 |
| City of La Villa | \$2,426.88 | 23% | \$1,684.75 |
| South Texas I.S.D. | \$119.39 | 1% | \$73.25 |
| South Texas College | \$378.03 | 4% | \$293.00 |
| Hidalgo County | \$1,594.64 | 15% | \$1,098.75 |
| Hidalgo Co. Drain. Dist. No. 1 | \$131.45 | 1% | \$73.25 |
| Hidalgo Co. E. S. D. No. 2 | \$84.80 | 0% | \$0.00 |

COMMENTS: PLEASE APPLY PROCEEDS PURSUANT TO TEXAS PROPERTY TAX CODE SECTION 34.06 (B) - (E). JUDGMENT YEARS ARE TO BE PAID BEFORE POST JUDGMENT YEARS. ANY REMAINING BALANCE SHOULD BE REMOVED.





213637

STYLE OF CASE: T-030-05-C; LA VILLA INDEPENDENT SCHOOL DISTRICT, CITY OF LA VILLA AND SOUTH TEXAS COLLEGE VS SAUL RIVERA

LEGAL DESCRIPTION: Lot 1, Block 52, Original Townsite Addition, An Addition To The Town Of La Villa, Hidalgo County, Texas, As Described In County Clerk's Document File Number 1222368, Deed Records Of Hidalgo County, Texas.

L2050-00-052-0001-00

PROPERTY LOCATION: GUMWOOD STREET

JUDGMENT DATE: May 12, 2014 DATE OF TAX SALE: July 1, 2014

YEARS IN JUDGMENT: 1987-2013 SHERIFF'S DEED RECORDED: Oct. 15, 2014

AMOUNT OF JUDGMENT: \$16,417.00 DATE OF TAX RESALE: June 7, 2016

COSTS OF SALE: \$1,243.00

AMOUNT OF BID: \$8,000.00

CURRENT APPRAISED VALUE: \$13,500.00 VALUE AT JUDGMENT: \$13,500.00

| CORRENT TRITICAL TRIBLE VALUE. \$13,500.00 | | VALUE AT OUDGIN | ЕПТ. ФТВ,500.00 |
|--|---------------------------------|---------------------------------|----------------------------|
| Entity Name | Judgment Amount Due Each Entity | Percentage To Be Received | Amount You Will Receive |
| La Villa I.S.D. | \$7,696.47 | 47% | \$3,175.79 |
| City of La Villa | \$4,941.90 | 30% | \$2,027.10 |
| South Texas I.S.D. | \$207.56 | 1% | \$67.57 |
| South Texas College | \$509.83 | 3% | \$202.71 |
| Hidalgo County | \$2,597.06 | 16% | \$1,081.12 |
| Hidalgo Co. Drain. Dist. No. 1 | \$315.32 | 2% | \$135.14 |
| Hidalgo Co. E. S. D. No. 2 | \$148.86 | 1% | \$67.57 |

COMMENTS: PLEASE APPLY PROCEEDS PURSUANT TO TEXAS PROPERTY TAX CODE SECTION 34.06 (B) - (E). JUDGMENT YEARS ARE TO BE PAID BEFORE POST JUDGMENT YEARS. ANY REMAINING BALANCE SHOULD BE REMOVED.





STYLE OF CASE: T-027-05-I; LA VILLA INDEPENDENT SCHOOL DISTRICT, CITY OF LA VILLA AND SOUTH TEXAS COLLEGE VS CARLOS MARTINEZ, ET AL

LEGAL DESCRIPTION: Lot 5, Block 2, Eastside Addition, An Addition To The City Of La Villa, Hidalgo County, Texas, As Described In Volume 934, Page 144, Deed Records Of Hidalgo County, Texas.

E1400-00-002-0005-00

PROPERTY LOCATION: E 5TH STREET

JUDGMENT DATE: Aug. 13, 2008

DATE OF TAX SALE: Nov. 4, 2008

YEARS IN JUDGMENT: 1983-2007 SHERIFF'S DEED RECORDED: Jan. 8, 2009

AMOUNT OF JUDGMENT: \$6,518.42 DATE OF TAX RESALE: June 7, 2016


COSTS OF SALE: \$2,818.00

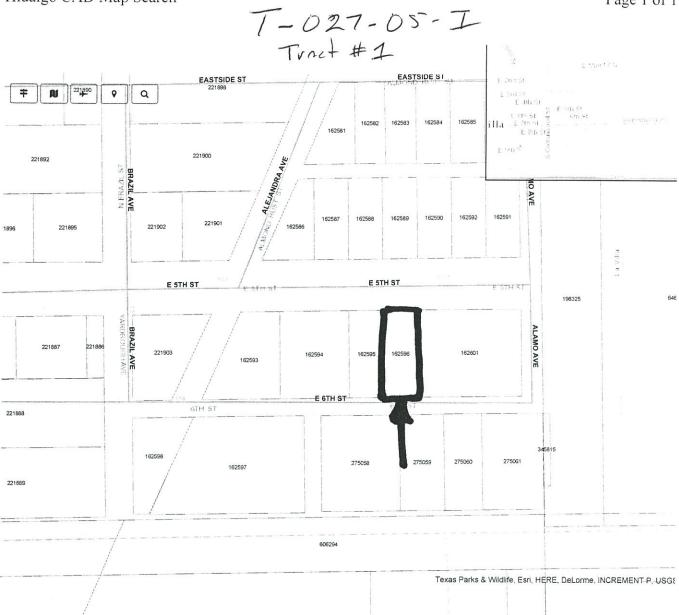
AMOUNT OF BID: \$6,000.00

CURRENT APPRAISED VALUE: \$11,700.00 VALUE AT JUDGMENT: \$5,395.00

| Entity Name | Judgment Amount Due Each Entity | Percentage To Be Received | Amount You Will Receive |
|--------------------------------|------------------------------------|---------------------------------|----------------------------|
| La Villa I.S.D. | \$3,039.45 | 47% | \$1,495.54 |
| City of La Villa | \$1,932.08 | 30% | \$954.60 |
| South Texas I.S.D. | \$90.99 | 1% | \$31.82 |
| South Texas College | \$131.77 | 2% | \$63.64 |
| Hidalgo County | \$1,030.63 | 16% | \$509.12 |
| Hidalgo Co. Drain. Dist. No. 1 | \$237.42 | 3% | \$95.46 |
| Hidalgo Co. E. S. D. No. 2 | \$56.08 | 1% | \$31.82 |

COMMENTS: PLEASE APPLY PROCEEDS PURSUANT TO TEXAS PROPERTY TAX CODE SECTION 34.06 (B) - (E). JUDGMENT YEARS ARE TO BE PAID BEFORE POST JUDGMENT YEARS. ANY REMAINING BALANCE SHOULD BE REMOVED.





STYLE OF CASE: T-027-05-I; LA VILLA INDEPENDENT SCHOOL DISTRICT, CITY OF LA VILLA AND SOUTH TEXAS COLLEGE VS CARLOS MARTINEZ, ET AL

LEGAL DESCRIPTION: Lot 8, Block 2, Eastside Addition, An Addition To The City Of La Villa, Hidalgo County, Texas, As Described In Deed Dated October 18, 1951, From Jesusa C. Hinojosa, Et Vir To Carlos Martinez, Recorded In Volume 732, Page 221, Deed Records Of Hidalgo County, Texas.

E1400-00-002-0008-00

PROPERTY LOCATION: ALMONDRA STREET

JUDGMENT DATE: Aug. 13, 2008

DATE OF TAX SALE: Nov. 4, 2008

YEARS IN JUDGMENT: 1983-2007 SHERIFF'S DEED RECORDED: Jan. 8, 2009

AMOUNT OF JUDGMENT: \$18,260.02 DATE OF TAX RESALE: June 7, 2016

COSTS OF SALE: \$2,818.00

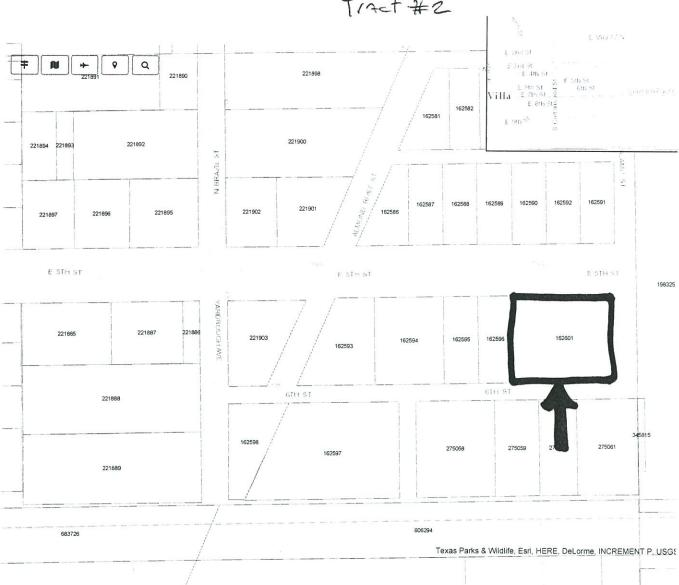
AMOUNT OF BID: \$14,000.00

CURRENT APPRAISED VALUE: \$29,835.00 VALUE AT JUDGMENT: \$13,757.00

| Entity Name | Judgment Amount Due Each Entity | Percentage To Be Received | Amount You Will Receive |
|--------------------------------|------------------------------------|---------------------------------|----------------------------|
| La Villa I.S.D. | \$8,549.17 | 47% | \$5,255.54 |
| City of La Villa | \$5,392.59 | 30% | \$3,354.60 |
| South Texas I.S.D. | \$252.06 | 1% | \$111.82 |
| South Texas College | \$371.03 | 2% | \$223.64 |
| Hidalgo County | \$2,894.91 | 16% | \$1,789.12 |
| Hidalgo Co. Drain. Dist. No. 1 | \$636.29 | 3% | \$335.46 |
| Hidalgo Co. E. S. D. No. 2 | \$163.97 | 1% | \$111.82 |

COMMENTS: PLEASE APPLY PROCEEDS PURSUANT TO TEXAS PROPERTY TAX CODE SECTION 34.06 (B) - (E). JUDGMENT YEARS ARE TO BE PAID BEFORE POST JUDGMENT YEARS. ANY REMAINING BALANCE SHOULD BE REMOVED.





STYLE OF CASE: T-1277-11-B; SHARYLAND INDEPENDENT SCHOOL DISTRICT AND SOUTH TEXAS COLLEGE VS VICTOR RUIZ, ET AL

LEGAL DESCRIPTION: Tract 1: Lot 1, Palm Village Subdivision, Unit 1, An Addition To The City Of Mission, Hidalgo County, Texas, According To The Map Or Plat Thereof, Recorded In Volume 20, Page 40, Map Records Of Hidalgo County, Texas. And **Tract 2**: Lot 4, Palm Village Subdivision, Unit 1, An Addition To The City Of Mission, Hidalgo County, Texas, According To The Map Or Plat Thereof, Recorded In Volume 20, Page 40, Map Records Of Hidalgo County, Texas.

P1800-01-000-0001-00 & P1800-01-000-0004-00

PROPERTY LOCATION: VILLAGE SQUARE

JUDGMENT DATE: June 11, 2015 DATE OF TAX SALE: Nov. 3, 2015

YEARS IN JUDGMENT: 1997-2014 SHERIFF'S DEED RECORDED: Dec. 21, 2015

AMOUNT OF JUDGMENT: \$13,385.98 DATE OF TAX RESALE: June 7, 2016

COSTS OF SALE: \$2,561.00

AMOUNT OF BID: \$9,500.00

CURRENT APPRAISED VALUE: \$16,970.00 VALUE AT JUDGMENT: \$16,970.00

| COMMENT THE MADE VILLER \$10,570.00 | | TABLE AT GODGITE ITT. \$10,970.00 | |
|-------------------------------------|---------------------------------|-----------------------------------|----------------------------|
| Entity Name | Judgment Amount Due Each Entity | Percentage To Be Received | Amount You Will Receive |
| Sharyland I.S.D. | \$6,685.30 | 50% | \$3,469.50 |
| City of Mission | \$2,756.30 | 21% | \$1,457.19 |
| South Texas I.S.D. | \$214.45 | 2% | \$138.78 |
| South Texas College | \$691.29 | 5% | \$346.95 |
| Hidalgo County | \$2,743.96 | 20% | \$1,387.80 |
| Hidalgo Co. Drain. Dist. No. 1 | \$282.16 | 2% | \$138.78 |
| Hidalgo Co. Road Dist. No. 5 | \$12.52 | 0% | \$0.00 |

COMMENTS: PLEASE APPLY PROCEEDS PURSUANT TO TEXAS PROPERTY TAX CODE SECTION 34.06 (B) - (E). JUDGMENT YEARS ARE TO BE PAID BEFORE POST JUDGMENT YEARS. ANY REMAINING BALANCE SHOULD BE REMOVED.

BIDDER: Arthur V. Torres, 1000 E. Vermont Ave, Unit 1106, McAllen, TX 78503



T- 1277-11-B



STYLE OF CASE: T-1086-08-E; SHARYLAND INDEPENDENT SCHOOL DISTRICT AND SOUTH TEXAS COLLEGE VS ANTONIO RAMIREZ JEREZ

LEGAL DESCRIPTION: The West 10 Acres, More Or Less, Out Of The South 20 Acres Of Lot 446, John H. Shary Subdivision, Described In Deed Volume 1430, Page 429, Deed Records Of Hidalgo County, Texas, Save And Except An 8.50 Acre Tract Described In Deed Volume 1959, Page 81, Conveyance By Metes And Bounds 8.70 Acres, More Or Less, A 0.50 Acre Tract Described In Deed Volume 2000, Page 721 And A 0.447 Acre Tract Described In Deed Volume 2011, Page 127, All In Deed Records Of Hidalgo County, Texas **Leaving A Residue Of 0.36 Acres, More Or Less.**

S2950-00-000-0446-21

PROPERTY LOCATION: NO PHOTO LANDLOCKED

JUDGMENT DATE: Aug. 31, 20111 DATE OF TAX SALE: Dec. 6, 2011

YEARS IN JUDGMENT: 1987-2010 SHERIFF'S DEED RECORDED: March 1, 2012

AMOUNT OF JUDGMENT: \$19.656.90 DATE OF TAX RESALE: June 7, 2016

COSTS OF SALE: \$2,550.00

AMOUNT OF BID: \$1,000.00

| CURRENT APPRAISED VALUE: \$39,591.00 | | VALUE AT JUDGM | ENT: \$33,879.00 |
|--------------------------------------|---------------------------------|---------------------|----------------------------|
| Entity Name | Judgment Amount Due Each Entity | Percentage To Be | Amount You Will Receive |

| Entity Name | Judgment Amount Due Each Entity | Percentage To Be Received | Amount You Will Receive |
|-----------------------------------|---------------------------------|---------------------------------|----------------------------|
| Sharyland I.S.D. | \$12,828.51 | 65% | \$0.00 |
| South Texas I.S.D. | \$371.27 | 2% | \$0.00 |
| South Texas College | \$921.23 | 5% | \$0.00 |
| Hidalgo County | \$4,683.17 | 24% | \$0.00 |
| Hidalgo Co. Drain. Dist. No. 1 | \$641.58 | 3% | \$0.00 |
| United Irrigation District | \$211.14 | 1% | \$0.00 |

COMMENTS: PLEASE APPLY PROCEEDS PURSUANT TO TEXAS PROPERTY TAX CODE SECTION 34.06 (B) - (E). JUDGMENT YEARS ARE TO BE PAID BEFORE POST JUDGMENT YEARS. ANY REMAINING BALANCE SHOULD BE REMOVED.

BIDDER: Arthur V. Torres, 1000 E. Vermont Ave, Unit 1106, McAllen, TX 78503





STYLE OF CASE: T-951-11-J; MISSION CONSOLIDATED INDEPENDENT SCHOOL DISTRICT AND SOUTH TEXAS COLLEGE VS STONEOAK DEVELOPMENT, LTD, ET AL

LEGAL DESCRIPTION: Lot 19, Spanish Groves Subdivision, A Subdivision In Hidalgo County, Texas, According To The Map Or Plat Thereof, Recorded In Volume 44, Page 85, Plat Records Of Hidalgo County, Texas.

S5303-00-000-0019-00

PROPERTY LOCATION: SOLAR

JUDGMENT DATE: May 12, 2014 DATE OF TAX SALE: July 1, 2014

YEARS IN JUDGMENT: 2007-2013 SHERIFF'S DEED RECORDED: Oct. 15, 2014

AMOUNT OF JUDGMENT: \$1,768.18 DATE OF TAX RESALE: June 7, 2016

COSTS OF SALE: \$560.00

AMOUNT OF BID: \$2,100.00

CURRENT APPRAISED VALUE: \$7,209.00 VALUE AT JUDGMENT: \$6,008.00

| Entity Name | Judgment Amount Due Each Entity | Percentage To Be Received | Amount You Will Receive |
|--------------------------------|------------------------------------|---------------------------------|----------------------------|
| Mission C.I.S.D. | \$768.31 | 43% | \$662.20 |
| City of Mission | \$399.86 | 23% | \$354.20 |
| South Texas I.S.D. | \$29.47 | 2% | \$30.80 |
| South Texas College | \$89.69 | 5% | \$77.00 |
| Hidalgo County | \$429.28 | 24% | \$369.60 |
| Hidalgo Co. Drain. Dist. No. 1 | \$51.57 | 3% | \$46.20 |

COMMENTS: PLEASE APPLY PROCEEDS PURSUANT TO TEXAS PROPERTY TAX CODE SECTION 34.06 (B) - (E). JUDGMENT YEARS ARE TO BE PAID BEFORE POST JUDGMENT YEARS. ANY REMAINING BALANCE SHOULD BE REMOVED.

BIDDER: Arthur V. Torres, 1000 E. Vermont Avenue, Apt. 1106, McAllen, TX 78503





STYLE OF CASE: T-561-98-A; MISSION CONSOLIDATED INDEPENDENT SCHOOL DISTRICT AND SOUTH TEXAS COLLEGE VS ISRAEL G. GARZA, ET AL.

LEGAL DESCRIPTION: Lot 7 Block 13, Southwest Addition, Hidalgo County Texas, As Per Map

Recorded In Volume 12 Page 36 Map Records, Hidalgo County, Texas.

S5250-01-013-0007-00

PROPERTY LOCATION: NICHOLSON AVENUE

JUDGMENT DATE: July 27, 1999

DATE OF TAX SALE: March 7, 2000

YEARS IN JUDGMENT: 1990-1998

SHERIFF'S DEED RECORDED: March 30, 2000

AMOUNT OF JUDGMENT: \$9,384.35

DATE OF TAX RESALE: June 7, 2016

COSTS OF SALE: \$1,639.00

AMOUNT OF BID: \$17,500.00

CURRENT APPRAISED VALUE: \$29,081.00

VALUE AT JUDGMENT: \$24,658.00

| Entity Name | Judgment Amount Due Each Entity | Percentage To Be Received | Amount You Will Receive |
|--------------------------------|---------------------------------|---------------------------------|----------------------------|
| Mission C.I.S.D. | \$4,160.14 | 45% | \$7,137.45 |
| City of Mission | \$2,179.26 | 23% | \$3,648.03 |
| Hidalgo-Kennedy Ed. Dist. 10 | \$853.74 | 9% | \$1,427.49 |
| South Texas I.S.D. | \$134.81 | 1% | \$158.61 |
| South Texas College | \$97.60 | 1% | \$158.61 |
| Hidalgo County | \$1,552.74 | 17% | \$2,696.37 |
| Hidalgo Co. Drain. Dist. No. 1 | \$347.69 | 4% | \$634.44 |
| Hidalgo Co. Road Dist. No. 5 | \$58.37 | 0% | \$0.00 |

COMMENTS: PLEASE APPLY PROCEEDS PURSUANT TO TEXAS PROPERTY TAX CODE SECTION 34.06 (B) - (E). JUDGMENT YEARS ARE TO BE PAID BEFORE POST JUDGMENT YEARS. ANY REMAINING BALANCE SHOULD BE REMOVED.

BIDDER: Sylvia Hernandez, 504 Melos Lane, Mission, TX 78574



T-561-98-A



STYLE OF CASE: T-207-10-G & T-847-04-A; SHARYLAND INDEPENDENT SCHOOL DISTRICT AND SOUTH TEXAS COLLEGE VS GLORIA E. QUINTANILLA

LEGAL DESCRIPTION: 0.19 Acres, More Or Less, Out Of Lot 182, John H. Shary Subdivision, A Subdivision To Hidalgo County, Texas, As Described In Volume 2800, Page 622, Official Records Of Hidalgo County, Texas.

S2950-00-000-0182-57

PROPERTY LOCATION: SEE MAP

JUDGMENT DATE: Aug.11, 2005 DATE OF TAX SALE: July 1, 2014

YEARS IN JUDGMENT: 1990-2012 SHERIFF'S DEED RECORDED: Oct 15, 2014

AMOUNT OF JUDGMENT: \$12,056.92 DATE OF TAX RESALE: June 7, 2016

COSTS OF SALE: \$3,514.00

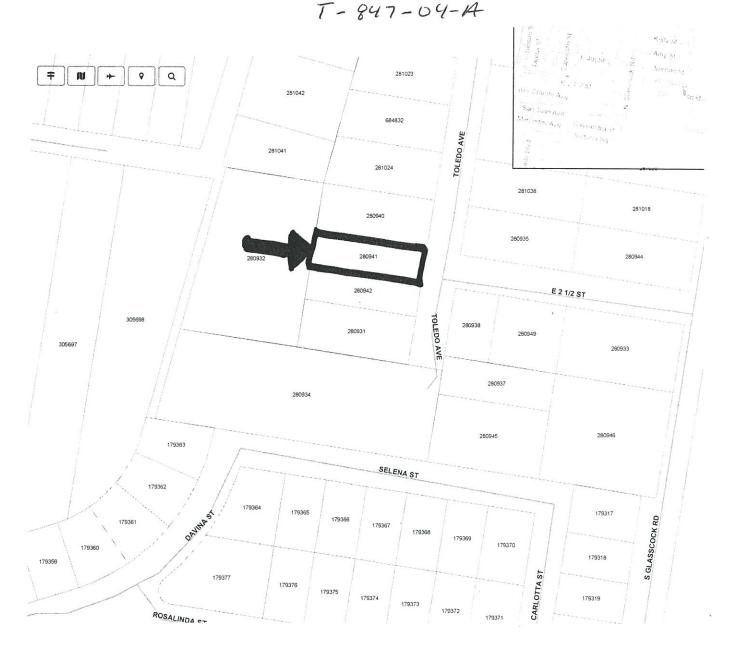
AMOUNT OF BID: \$6,100.00

CURRENT APPRAISED VALUE: \$25,542.00 VALUE AT JUDGMENT: \$19,157.00

| Entity Name | Judgment Amount Due Each Entity | Percentage To Be Received | Amount You Will Receive |
|--------------------------------|------------------------------------|---------------------------------|----------------------------|
| Sharyland I.S.D. | \$5,852.32 | 49% | \$1,267.14 |
| City of Mission | \$2,522.80 | 21% | \$543.06 |
| Hidalgo-Kennedy Ed. Dist. 10 | \$323.43 | 3% | \$77.58 |
| South Texas I.S.D. | \$189.83 | 2% | \$51.72 |
| South Texas College | \$494.05 | 4% | \$103.44 |
| Hidalgo County | \$2,339.85 | 19% | \$491.34 |
| Hidalgo Co. Drain. Dist. No. 1 | \$310.51 | 2% | \$51.72 |
| Hidalgo Co. Road Dist. No. 5 | \$24.13 | 0% | \$0.00 |

COMMENTS: PLEASE APPLY PROCEEDS PURSUANT TO TEXAS PROPERTY TAX CODE SECTION 34.06 (B) - (E). JUDGMENT YEARS ARE TO BE PAID BEFORE POST JUDGMENT YEARS. ANY REMAINING BALANCE SHOULD BE REMOVED.





STYLE OF CASE: T-2757-09-E; HIDALGO COUNTY, HIDALGO COUNTY DRAINAGE DISTRICT # 1 AND CITY OF PHARR VS EDUARDO DE LA PARRA Y. ECHALAZ

LEGAL DESCRIPTION: Lot No. 6, Block 18, Citrus Bay Subdivision, An Addition To The City Of Pharr, Texas According To The Map Or Plat Thereof Recorded In The Office Of The County Clerk Of Hidalgo County, Texas And More Particularly Described In That Deed Dated April 17, 1981 From Citrus Lake Development Corporation To Eduardo De La Parra Y. Echalaz A/K/A Eduardo De La Parray Y. Echalaz, Recorded In Volume 1774, Page 703, Real Property Records, Hidalgo County, Texas.

C4700-00-018-0006-00

PROPERTY LOCATION: 309 MEANDERING WAY

JUDGMENT DATE: Feb 23, 2012 DATE OF TAX SALE: Sept. 2, 2014

YEARS IN JUDGMENT: 1999-2011 SHERIFF'S DEED RECORDED: Nov. 12, 2014

AMOUNT OF JUDGMENT: \$15,365.43 DATE OF TAX RESALE: June 7, 2016


COSTS OF SALE: \$1,555.00

AMOUNT OF BID: \$18,600.00

CURRENT APPRAISED VALUE: \$19,800.00 VALUE AT JUDGMENT: \$19,440.00

| Entity Name | Judgment Amount Due Each Entity | Percentage To Be Received | Amount You Will Receive |
|--------------------------------|------------------------------------|---------------------------------|----------------------------|
| Pharr-San Juan-Alamo ISD | \$7,816.44 | 52% | \$8,863.40 |
| City of Pharr | \$3,601.98 | 23% | \$3,920.35 |
| South Texas I.S.D. | \$229.83 | 1% | \$170.45 |
| South Texas College | \$488.45 | 3% | \$511.35 |
| Hidalgo County | \$2,795.70 | 18% | \$3,068.10 |
| Hidalgo Co. Drain. Dist. No. 1 | \$433.03 | 3% | \$511.35 |

COMMENTS: PLEASE APPLY PROCEEDS PURSUANT TO TEXAS PROPERTY TAX CODE SECTION 34.06 (B) - (E). JUDGMENT YEARS ARE TO BE PAID BEFORE POST JUDGMENT YEARS. ANY REMAINING BALANCE SHOULD BE REMOVED.





STYLE OF CASE: T-2644-12-G; PHARR - SAN JUAN - ALAMO INDEPENDENT SCHOOL DISTRICT AND SOUTH TEXAS COLLEGE VS FORTUNATO CESPEDES, ET AL

LEGAL DESCRIPTION: Lot 62, Southside Village Subdivision, Hidalgo County, Texas, According To The Map Or Plat Thereof, Recorded In Volume 88, Page 141, Map Records Of Hidalgo County, Texas.

S5070-00-000-0062-00

PROPERTY LOCATION: JOHNSON DRIVE

JUDGMENT DATE: Sept. 17, 2015 DATE OF TAX SALE: Nov. 3, 2015

YEARS IN JUDGMENT: 2004-2014 SHERIFF'S DEED RECORDED: Dec. 21, 2015

AMOUNT OF JUDGMENT: \$15,425.71 DATE OF TAX RESALE: June 7, 2016

COSTS OF SALE: \$2,279.00

AMOUNT OF BID: \$11,000.00

CURRENT APPRAISED VALUE: \$20,453.00 VALUE AT JUDGMENT: \$22,656.00

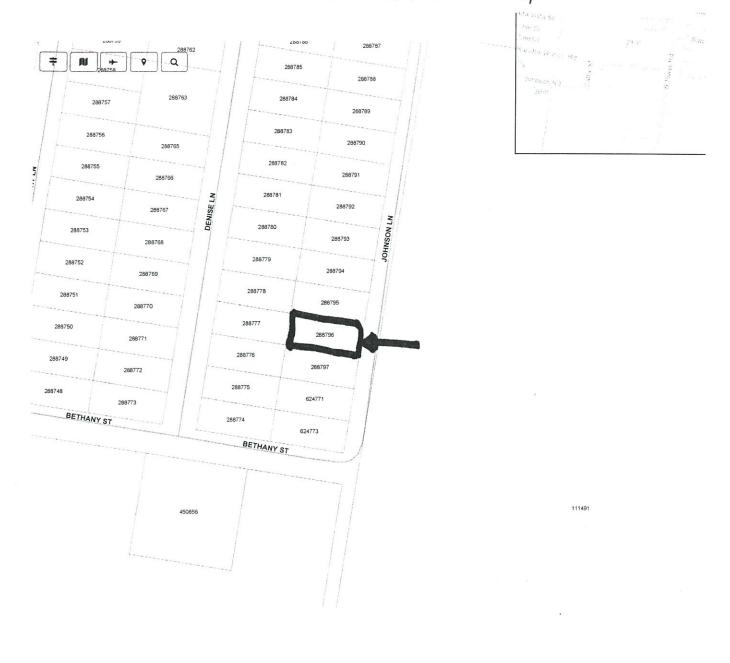
| Entity Name | Judgment Amount Due Each Entity | Percentage To Be Received | Amount You Will Receive |
|--------------------------------|---------------------------------|---------------------------------|----------------------------|
| Pharr-San Juan-Alamo ISD | \$9,929.17 | 64% | \$5,581.44 |
| South Texas I.S.D | \$292.23 | 2% | \$174.42 |
| South Texas College | \$962.06 | 6% | \$523.26 |
| Hidalgo County | \$3,689.45 | 24% | \$2,093.04 |
| Hidalgo Co. Drain. Dist. No. 1 | \$402.24 | 3% | \$261.63 |
| Hidalgo Co. E.S.D. Dist. No. 4 | \$150.56 | 1% | \$87.21 |

COMMENTS: PLEASE APPLY PROCEEDS PURSUANT TO TEXAS PROPERTY TAX CODE SECTION 34.06 (B) - (E). JUDGMENT YEARS ARE TO BE PAID BEFORE POST JUDGMENT YEARS. ANY REMAINING BALANCE SHOULD BE REMOVED.

BIDDER: James P. Atkins, 2408 Kiwi Avenue, McAllen, TX 78504



T-2644-12-G



STYLE OF CASE: T-2567-13-H; PHARR - SAN JUAN - ALAMO INDEPENDENT SCHOOL DISTRICT, CITY OF PHARR AND SOUTH TEXAS COLLEGE VS RODOLFO ESCOBEDO DECEASED, ET AL

LEGAL DESCRIPTION: Lot 12, Block 2, Bustamente Subdivision, Hidalgo County, Texas, According To The Map Or Plat Thereof, Recorded In Volume 12, Page 46, Map Records Of Hidalgo County, Texas.

B5400-00-002-0012-00

PROPERTY LOCATION: 910 E ELLER STREET

JUDGMENT DATE: June 15, 2015

DATE OF TAX SALE: Nov. 3, 2015

YEARS IN JUDGMENT: 1996-2014 SHERIFF'S DEED RECORDED: Dec. 21, 2015

AMOUNT OF JUDGMENT: \$13,723.62 DATE OF TAX RESALE: June 7, 2016

COSTS OF SALE: \$1,908.00

AMOUNT OF BID: \$14,100.00

| CURRENT APPRAISED VALUE: \$18,469.00 | | VALUE AT JUDGMENT: \$18,469.00 | |
|--------------------------------------|---------------------------------|---------------------------------|----------------------------|
| Entity Name | Judgment Amount Due Each Entity | Percentage To Be Received | Amount You Will Receive |
| Pharr-San Juan-Alamo ISD | \$6,465.15 | 47% | \$5,730.24 |
| City of Pharr | \$3,319.24 | 24% | \$2,926.08 |
| South Texas I.S.D. | \$214.61 | 2% | \$243.84 |
| South Texas College | \$686.32 | 5% | \$609.60 |
| Hidalgo County | \$2,758.66 | 20% | \$2,438.40 |
| Hidalgo Co. Drain. Dist. No. 1 | \$279.64 | 2% | \$243.84 |

COMMENTS: PLEASE APPLY PROCEEDS PURSUANT TO TEXAS PROPERTY TAX CODE SECTION 34.06 (B) - (E). JUDGMENT YEARS ARE TO BE PAID BEFORE POST JUDGMENT YEARS. ANY REMAINING BALANCE SHOULD BE REMOVED.



T-2567-13-H



STYLE OF CASE: T-2014-13-G; PHARR - SAN JUAN - ALAMO INDEPENDENT SCHOOL DISTRICT, CITY OF PHARR AND SOUTH TEXAS COLLEGE VS HORTENCIA ESTRADA

LEGAL DESCRIPTION: Lots 5 And 6, Block 100, Third Addition To Hackberry Addition, An Addition In The City Of Pharr, Hidalgo County, Texas, According To The Map Or Plat Thereof, Recorded In Volume 7, Page 26, Map Records Of Hidalgo County, Texas.

H0450-00-100-0005-00

PROPERTY LOCATION: E CHAPA AVENUE

JUDGMENT DATE: Aug. 27, 2015

DATE OF TAX SALE: Nov. 3, 2015

YEARS IN JUDGMENT: 1993-2014

SHERIFF'S DEED RECORDED: Dec. 21, 2015

AMOUNT OF JUDGMENT: \$28,418.15

DATE OF TAX RESALE: June 7, 2016

COSTS OF SALE: \$1,931.00


AMOUNT OF BID: \$11,000.00

CURRENT APPRAISED VALUE: \$20,908.00 VALUE AT JUDGMENT: \$20,908.00

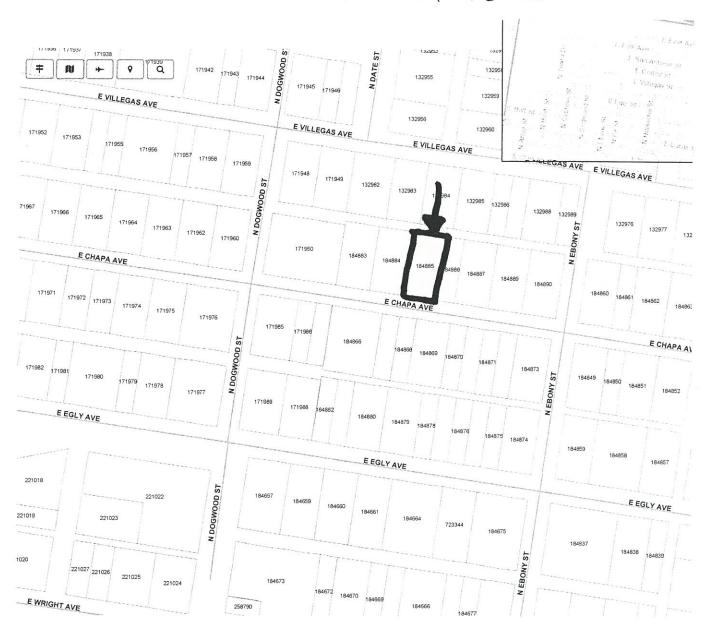
| Entity Name | Judgment Amount Due Each Entity | Percentage To Be Received | Amount You Will Receive |
|--------------------------------|------------------------------------|---------------------------------|----------------------------|
| Pharr-San Juan-Alamo ISD | \$12,221.30 | 43% | \$3,899.67 |
| City of Pharr | \$7,258.86 | 25% | \$2,267.25 |
| South Texas I.S.D. | \$504.47 | 2% | \$181.38 |
| South Texas College | \$1,343.11 | 5% | \$453.45 |
| Hidalgo County | \$6,368.92 | 22% | \$1,995.18 |
| Hidalgo Co. Drain. Dist. No. 1 | \$721.49 | 3% | \$272.07 |

COMMENTS: PLEASE APPLY PROCEEDS PURSUANT TO TEXAS PROPERTY TAX CODE SECTION 34.06 (B) - (E). JUDGMENT YEARS ARE TO BE PAID BEFORE POST JUDGMENT YEARS. ANY REMAINING BALANCE SHOULD BE REMOVED.

BIDDER: DM4 Realty Investments, 3607 N. 34th Lane, McAllen, TX 78501



T-2014-13-6



STYLE OF CASE: T-1456-12-A; VALLEY VIEW INDEPENDENT SCHOOL DISTRICT AND SOUTH TEXAS COLLEGE VS GERARDO A. GUTIERREZ

LEGAL DESCRIPTION: The Northeast 2.33 Acres, More Or Less, Out Of Lot 375, Kelly Tract Subdivision, A Subdivision In The City Of Pharr, Hidalgo County, Texas, As Described In Clerk's File #1105302, Official Records Of Hidalgo County, Texas.

K2400-00-000-0375-00

PROPERTY LOCATION: SEE MAP, NO PHOTO LANDLOCKED

JUDGMENT DATE: Sept. 23, 2013 DATE OF TAX SALE: March 6, 2014

YEARS IN JUDGMENT: 2007-2012 SHERIFF'S DEED RECORDED: July 28, 2014

AMOUNT OF JUDGMENT: \$6,960.38 DATE OF TAX RESALE: June 7, 2016

COSTS OF SALE: \$1,027.00

AMOUNT OF BID: \$73,000.00

CURRENT APPRAISED VALUE: \$90,870.00 VALUE AT JUDGMENT: \$22,033.00

| Entity Name | Judgment Amount Due Each Entity | Percentage To Be Received | Amount You Will Receive |
|--------------------------------|------------------------------------|---------------------------------|----------------------------|
| Valley View ISD | \$3,214.84 | 46% | \$33,107.58 |
| City of Pharr | \$1,657.57 | 24% | \$17,273.52 |
| South Texas I.S.D. | \$119.75 | 2% | \$1,439.46 |
| South Texas College | \$366.91 | 5% | \$3,598.65 |
| Hidalgo County | \$1,436.11 | 21% | \$15,114.33 |
| Hidalgo Co. Drain. Dist. No. 1 | \$165.20 | 2% | \$1,439.46 |

COMMENTS: PLEASE APPLY PROCEEDS PURSUANT TO TEXAS PROPERTY TAX CODE SECTION 34.06 (B) - (E). JUDGMENT YEARS ARE TO BE PAID BEFORE POST JUDGMENT YEARS. ANY REMAINING BALANCE SHOULD BE REMOVED.

BIDDER: Don P. & Mary T. Dyer, 2011 W. Doffing Canal Road, Pharr, TX 78577

1 1 1 2 2 3 4 4 8 8 8 35th 31RE T-1456-12-A SON KEYSTONE BUSINESS GENTER **ַ** WLIEF WEW WO SCH DIST ϖ K2400-00-000-0376-15)0-000-0377-05 -03 K2400-00-000-0361-17 -07 ω TYLER MORGAN WAREHOUSE SUBD. ٥ K2400-00-000-0361-15 K2400-00-000-0378-05 ANAYA ROAD P.E.D.C. #1 -10 ω PH. I 8004501 72 BECKER B.R. BECKER PH II 8352500 3 K2400-12-13 LOT 1A 40 B367601 38 67 LOT 12-A LOT 13-A 89 69 11 70 32 10

STYLE OF CASE: T-1237-11-B; HIDALGO COUNTY, HIDALGO COUNTY DRAINAGE DISTRICT # 1 AND CITY OF PHARR VS ALFREDO OLVERA, ET AL

LEGAL DESCRIPTION: All Of Lot Eighteen (18), Of Villas Del Valle, Hidalgo County, Texas, According To The Map Or Plat Thereof Recorded In The Office Of The County Clerk Of Hidalgo County, Texas, And Being More Particularly Described In That Warranty Deed Recorded On July 5, 1990 In Volume 2936, Page 335, Document Number 169055, Official Records, Hidalgo County, Texas, Carried In Tax Rolls As VILLAS DEL VALLE LOT 18.

V3820-00-000-0018-00

Property Location: 500 SANTA ANGELA STREET

JUDGMENT DATE: April 29, 2013 DATE OF TAX SALE: Sept. 2, 2014

YEARS IN JUDGMENT: 1990-2012 SHERIFF'S DEED RECORDED: Nov. 12, 2014

AMOUNT OF JUDGMENT: \$17,589.46 DATE OF TAX RESALE: June 7, 2016

COSTS OF SALE: \$1,750.00

AMOUNT OF BID: \$14,500.00

CURRENT APPRAISED VALUE: \$24,716.00 VALUE AT JUDGMENT: \$20,322.00

| Entity Name | Judgment Amount Due Each Entity | Percentage To Be Received | Amount You Will Receive |
|--------------------------------|---------------------------------|---------------------------------|----------------------------|
| Pharr-San Juan-Alamo ISD | \$9,032.99 | 52% | \$6,630.00 |
| City of Pharr | \$3,856.44 | 22% | \$2,805.00 |
| South Texas I.S.D. | \$262.67 | 1% | \$127.50 |
| South Texas College | \$726.66 | 4% | \$510.00 |
| Hidalgo County | \$3,338.90 | 19% | \$2,422.50 |
| Hidalgo Co. Drain. Dist. No. 1 | \$371.80 | 2% | \$255.00 |

COMMENTS: PLEASE APPLY PROCEEDS PURSUANT TO TEXAS PROPERTY TAX CODE SECTION 34.06 (B) - (E). JUDGMENT YEARS ARE TO BE PAID BEFORE POST JUDGMENT YEARS. ANY REMAINING BALANCE SHOULD BE REMOVED.

BIDDER: Charlie-Ray James Investments, 2606 N. Shary Road, Mission, TX 78572



T-1237-11-B



STYLE OF CASE: T-1179-10-F; HIDALGO COUNTY, HIDALGO COUNTY DRAINAGE DISTRICT # 1 AND CITY OF PHARR VS JORGE SAIDE HANDAL, ET. AL.

LEGAL DESCRIPTION: Lot 4, Block 20, Citrus Bay Subdivision, A/K/A Citrus Bay Unit No. 2, An Addition To The City Of Pharr, According To The Map Or Plat Thereof Recorded In The Office Of The County Clerk Of Hidalgo County, Texas, And More Particularly Described In That Deed Dated March 7, 1981 From Citrus City Lake Development Corporation To Jorge Saide Handal And Wife Myrna Garza T. De Saide Recorded In Volume 1753, Page 314, Real Property Records, Hidalgo County, Texas.

C4700-00-020-0004-00

PROPERTY LOCATION: 219 MERRY WAY

JUDGMENT DATE: June 13, 2013 DATE OF TAX SALE: Sept. 2, 2014

YEARS IN JUDGMENT: 2000-2012 SHERIFF'S DEED RECORDED: Nov. 12, 2014

AMOUNT OF JUDGMENT: \$14,016.78 DATE OF TAX RESALE: June 7, 2016

COSTS OF SALE: \$1,871.00

AMOUNT OF BID: \$15,600.00

CURRENT APPRAISED VALUE: \$19,800.00 VALUE AT JUDGMENT: \$19,440.00

| Entity Name | Judgment Amount Due Each Entity | Percentage To Be Received | Amount You Will Receive |
|--------------------------------|------------------------------------|---------------------------------|----------------------------|
| Pharr-San Juan-Alamo ISD | \$7,090.08 | 51% | \$7,001.79 |
| City of Pharr | \$3,147.56 | 22% | \$3,020.38 |
| South Texas I.S.D. | \$200.34 | 1% | \$137.29 |
| South Texas College | \$666.24 | 5% | \$686.45 |
| Hidalgo County | \$2,663.35 | 19% | \$2,608.51 |
| Hidalgo Co. Drain. Dist. No. 1 | \$249.21 | 2% | \$274.58 |

COMMENTS: PLEASE APPLY PROCEEDS PURSUANT TO TEXAS PROPERTY TAX CODE SECTION 34.06 (B) - (E). JUDGMENT YEARS ARE TO BE PAID BEFORE POST JUDGMENT YEARS. ANY REMAINING BALANCE SHOULD BE REMOVED.





STYLE OF CASE: T-1107-14-D; PHARR - SAN JUAN - ALAMO INDEPENDENT SCHOOL DISTRICT, CITY OF PHARR AND SOUTH TEXAS COLLEGE VS REYNALDO IZAGUIRRE, ET AL

LEGAL DESCRIPTION: Lot 14, Block 6, Hidalgo Park Estates, A Subdivision In Hidalgo County, Texas, According To The Map Or Plat Thereof, Recorded In Volume 14, Page 12, Map Records Of Hidalgo County, Texas.

H2650-00-006-0014-00

PROPERTY LOCATION: 204 JEFF DRIVE

JUDGMENT DATE: Nov. 19, 2015

DATE OF TAX SALE: March 1, 2016

YEARS IN JUDGMENT: 1997-2014

SHERIFF'S DEED RECORDED: April 26, 2016

AMOUNT OF JUDGMENT: \$9,764.18

DATE OF TAX RESALE: June 7, 2016

COSTS OF SALE: \$2,300.00

AMOUNT OF BID: \$13,000.00

| CURRENT APPRAISED VALUE: \$13,375.00 | | VALUE AT JUDGMENT: \$13,375.00 | |
|--------------------------------------|-----------------|---------------------------------------|------------|
| Entity Name | Judgment Amount | Percentage | Amount You |

| Entity Name | Due Each Entity | To Be Received | Will Receive |
|--------------------------------|-----------------|-------------------|--------------|
| Pharr-San Juan-Alamo ISD | \$6,004.51 | 61% | \$6,527.00 |
| City of Pharr | \$1,662.62 | 17% | \$1,819.00 |
| South Texas I.S.D. | \$114.99 | 1% | \$107.00 |
| South Texas College | \$377.12 | 4% | \$428.00 |
| Hidalgo County | \$1,440.02 | 15% | \$1,605.00 |
| Hidalgo Co. Drain. Dist. No. 1 | \$164.92 | 2% | \$214.00 |

COMMENTS: PLEASE APPLY PROCEEDS PURSUANT TO TEXAS PROPERTY TAX CODE SECTION 34.06 (B) - (E). JUDGMENT YEARS ARE TO BE PAID BEFORE POST JUDGMENT YEARS. ANY REMAINING BALANCE SHOULD BE REMOVED.



T-1107-14-D



STYLE OF CASE: T-0992-14-H; PHARR - SAN JUAN - ALAMO INDEPENDENT SCHOOL DISTRICT, CITY OF PHARR AND SOUTH TEXAS COLLEGE VS MARIA AMPARO RESENDEZ

LEGAL DESCRIPTION: Lot One Hundred Fifteen (115), VILLA DEL NORTE SUBDIVISION, Hidalgo County, Texas, According To The Map Or Plat Thereof Recorded In Volume 29, Page 34-B, Of The Map Records In The Office Of The County Clerk Of Hidalgo County, Texas. V3555-00-000-0115-00

PROPERTY LOCATION: 401 FLORES STREET

JUDGMENT DATE: May 18, 2015

DATE OF TAX SALE: Nov. 3, 2015

YEARS IN JUDGMENT: 2001-2014 SHERIFF'S DEED RECORDED: Dec. 21, 2015

AMOUNT OF JUDGMENT: \$9,329.60 DATE OF TAX RESALE: June 7, 2016

COSTS OF SALE: \$1,093.00

AMOUNT OF BID: \$15,100.00

Hidalgo Co. Drain. Dist. No. 1

CURRENT APPRAISED VALUE: \$20,237.00

Entity Name Judgment Amount Percentage **Amount You Due Each Entity** To Be Will Receive Received Pharr-San Juan-Alamo ISD \$5,142.92 55% \$7,703.85 \$1,813.08 19% \$2,661.33 City of Pharr 2% \$280.14 South Texas I.S.D. \$141.77 **South Texas College** \$475.55 5% \$700.35 **Hidalgo County** \$1,570.76 17% \$2,381.19


VALUE AT JUDGMENT: \$20,237.00

2%

\$280.14

COMMENTS: PLEASE APPLY PROCEEDS PURSUANT TO TEXAS PROPERTY TAX CODE SECTION 34.06 (B) - (E). JUDGMENT YEARS ARE TO BE PAID BEFORE POST JUDGMENT YEARS. ANY REMAINING BALANCE SHOULD BE REMOVED.

\$185.52



T-0992-14-H



STYLE OF CASE: T-840-10-A; HIDALGO COUNTY, HIDALGO COUNTY DRAINAGE DISTRICT # 1 AND CITY OF PHARR VS MANUELA Z. DE FLORES, ET AL

LEGAL DESCRIPTION: Lot Ten (10), Block Eighteen (18), Original Townsite Of Pharr, According To The Map Or Plat Thereof Recorded In The Office Of The County Clerk Of Hidalgo County, Texas And More Particularly Described In That Deed Dated June 25, 1935 From Martina Laredo To Alfonso Flores, Recorded In Volume 406, Page 216, Real Property Records, Hidalgo County, Texas.

P6400-00-018-0010-00

PROPERTY LOCATION: CLARK AVENUE

JUDGMENT DATE: Nov. 21, 2013 DATE OF TAX SALE: July 7, 2015

YEARS IN JUDGMENT: 1996-2012 SHERIFF'S DEED RECORDED: Sept. 9, 2015

AMOUNT OF JUDGMENT: \$29,170.64 DATE OF TAX RESALE: June 7, 2016

COSTS OF SALE: \$2,128.00

AMOUNT OF BID: \$20,500.00

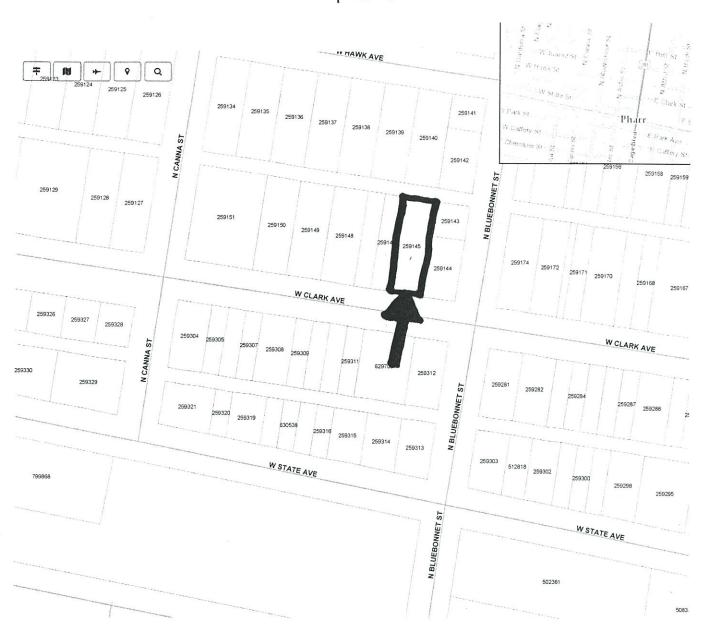
CURRENT APPRAISED VALUE: \$32,423.00 VALUE AT JUDGMENT: \$34,699.00

| Entity Name | Judgment Amount Due Each Entity | Percentage To Be Received | Amount You Will Receive |
|--------------------------------|------------------------------------|---------------------------------|----------------------------|
| Pharr-San Juan-Alamo ISD | \$16,609.05 | 56% | \$10,288.32 |
| City of Pharr | \$5,450.64 | 19% | \$3,490.68 |
| South Texas I.S.D. | \$475.32 | 2% | \$367.44 |
| South Texas College | \$1,566.29 | 5% | \$918.60 |
| Hidalgo County | \$4,631.54 | 16% | \$2,939.52 |
| Hidalgo Co. Drain. Dist. No. 1 | \$437.80 | 2% | \$367.44 |

COMMENTS: PLEASE APPLY PROCEEDS PURSUANT TO TEXAS PROPERTY TAX CODE SECTION 34.06 (B) - (E). JUDGMENT YEARS ARE TO BE PAID BEFORE POST JUDGMENT YEARS. ANY REMAINING BALANCE SHOULD BE REMOVED.

BIDDER: Land Grabber LLC, 550 W. 3 Mile Line, Palmhurst, TX 78573





STYLE OF CASE: T-695-11-I; HIDALGO COUNTY, HIDALGO COUNTY DRAINAGE DISTRICT # 1 AND CITY OF PHARR VS ALICIA MARIA SANCHEZ, ET AL

LEGAL DESCRIPTION: All Of Lot 27, Citrus Trails Subdivision, Hidalgo County, Texas, According To The Map Or Plat Thereof Recorded In The Office Of The County Clerk Of Hidalgo County, Texas, And Being More Particularly Described In That Warranty Deed With Vendor's Lien Recorded On May 8, 1998 In Document Number 675878, Official Records, Hidalgo County, Texas.

C5353-00-000-0027-00

PROPERTY LOCATION: WESTWARD TRAIL

JUDGMENT DATE: Aug. 19, 2014

DATE OF TAX SALE: Nov. 3, 2015

YEARS IN JUDGMENT: 1999-2013

SHERIFF'S DEED RECORDED: Dec. 21, 2015

AMOUNT OF JUDGMENT: \$15,710.80

DATE OF TAX RESALE: June 7, 2016

COSTS OF SALE: \$2,477.00

AMOUNT OF BID: \$19,800.00

| C | ******* |
|--------------------------------------|--------------------------------|
| CURRENT APPRAISED VALUE: \$17,700.00 | VALUE AT JUDGMENT: \$17,700.00 |

| Entity Name | Judgment Amount Due Each Entity | Percentage To Be Received | Amount You Will Receive |
|--------------------------------|------------------------------------|---------------------------------|----------------------------|
| Pharr-San Juan-Alamo ISD | \$6,247.79 | 40% | \$6,929.20 |
| City of Pharr | \$4,269.19 | 27% | \$4,677.21 |
| South Texas I.S.D. | \$268.01 | 2% | \$346.46 |
| South Texas College | \$946.10 | 6% | \$1,039.38 |
| Hidalgo County | \$3,643.13 | 23% | \$3,984.29 |
| Hidalgo Co. Drain. Dist. No. 1 | \$336.58 | 2% | \$346.46 |

COMMENTS: PLEASE APPLY PROCEEDS PURSUANT TO TEXAS PROPERTY TAX CODE SECTION 34.06 (B) - (E). JUDGMENT YEARS ARE TO BE PAID BEFORE POST JUDGMENT YEARS. ANY REMAINING BALANCE SHOULD BE REMOVED.

BIDDER: Tax Ranch LLC, 3910 W. Freddy Gonzalez, Edinburg, TX 78539





STYLE OF CASE: T-694-11-F; HIDALGO COUNTY, HIDALGO COUNTY DRAINAGE DISTRICT # 1 AND CITY OF PHARR VS SERVANDE RAMIREZ

LEGAL DESCRIPTION: The West 108 Feet Of The East 248 Feet Of The North 100 Feet Of The East Half Of Block "B" Of The Adjacent Acreage To The Pharr Townsite In Hidalgo County, Texas, According To The Map Or Plat Thereof Recorded In The Office Of The County Clerk Of Hidalgo County, Texas, And Being More Particularly Described In That Warranty Deed Recorded On January 6, 1958 In Volume 906, Page 341, Document Number 277, Deed Records, Hidalgo County, Texas, Carried In Tax Rolls As PHARR ADJACENT ACRES W108'-E248'-N100'-E 1/2 BLK B.

P6200-00-00B-0000-02

PROPERTY LOCATION: W EGLY STREET

JUDGMENT DATE: June 27, 2013 DATE OF TAX SALE: Sept. 2, 2014

YEARS IN JUDGMENT: 2002-2012 SHERIFF'S DEED RECORDED: Nov. 12, 2014

AMOUNT OF JUDGMENT: \$14,406.29 DATE OF TAX RESALE: June 7, 2016

COSTS OF SALE: \$2,130.00

AMOUNT OF BID: \$15,000.00


CURRENT APPRAISED VALUE: \$21,600.00

Entity Name
Judgment Amount
Percentage
Amount You

| Entity Name | Judgment Amount Due Each Entity | Percentage To Be Received | Amount You Will Receive |
|--------------------------------|------------------------------------|---------------------------------|----------------------------|
| Pharr-San Juan-Alamo ISD | \$7,295.57 | 50% | \$6,435.00 |
| City of Pharr | \$2,969.70 | 21% | \$2,702.70 |
| South Texas I.S.D. | \$217.12 | 2% | \$257.40 |
| South Texas College | \$770.47 | 5% | \$643.50 |
| Hidalgo County | \$2,876.22 | 20% | \$2,574.00 |
| Hidalgo Co. Drain. Dist. No. 1 | \$277.21 | 2% | \$257.40 |

COMMENTS: PLEASE APPLY PROCEEDS PURSUANT TO TEXAS PROPERTY TAX CODE SECTION 34.06 (B) - (E). JUDGMENT YEARS ARE TO BE PAID BEFORE POST JUDGMENT YEARS. ANY REMAINING BALANCE SHOULD BE REMOVED.

BIDDER: James P. Atkins, 2408 Kiwi Avenue, McAllen, TX 78504





STYLE OF CASE: T-661-11-F; HIDALGO COUNTY, HIDALGO COUNTY DRAINAGE DISTRICT # 1 AND CITY OF PHARR VS ARTURO ALANIZ, JR.

LEGAL DESCRIPTION: All Of Lot 180, La Quinta Subdivision, An Addition To The City Of Pharr, Hidalgo County, Texas, According To The Map Or Plat Thereof Recorded In The Office Of The County Clerk Of Hidalgo County, Texas, And Being More Particularly Described In That Warranty Deed Recorded On July 18, 1995 In Document Number 463878, Official Records, Hidalgo County, Texas.

L1810-00-000-0180-00

PROPERTY LOCATION: W EGLY AVENUE

JUDGMENT DATE: March 14, 2014 DATE OF TAX SALE: Sept. 2, 2014

YEARS IN JUDGMENT: 1997-2013 SHERIFF'S DEED RECORDED: Nov. 12, 2014

AMOUNT OF JUDGMENT: \$13,538.02 DATE OF TAX RESALE: June 7, 2016

COSTS OF SALE: \$1,600.00

AMOUNT OF BID: \$20,000.00

CURRENT APPRAISED VALUE: \$17,774.00 VALUE AT JUDGMENT: \$15,140.00

| Entity Name | Judgment Amount Due Each Entity | Percentage To Be Received | Amount You Will Receive |
|--------------------------------|------------------------------------|---------------------------------|----------------------------|
| Pharr-San Juan-Alamo ISD | \$6,781.49 | 49% | \$9,016.00 |
| City of Pharr | \$2,992.28 | 22% | \$4,048.00 |
| South Texas I.S.D. | \$203.21 | 2% | \$368.00 |
| South Texas College | \$654.84 | 5% | \$920.00 |
| Hidalgo County | \$2,653.54 | 20% | \$3,680.00 |
| Hidalgo Co. Drain. Dist. No. 1 | \$252.66 | 2% | \$368.00 |

COMMENTS: PLEASE APPLY PROCEEDS PURSUANT TO TEXAS PROPERTY TAX CODE SECTION 34.06 (B) - (E). JUDGMENT YEARS ARE TO BE PAID BEFORE POST JUDGMENT YEARS. ANY REMAINING BALANCE SHOULD BE REMOVED.

BIDDER: Victor M. Alvarez, 811 Granada Avenue, Pharr, TX 78577





30m 100ft

STYLE OF CASE: T-560-11-B; PHARR - SAN JUAN - ALAMO INDEPENDENT SCHOOL DISTRICT AND SOUTH TEXAS COLLEGE VS PEDRO J. GARCIA FUNES

LEGAL DESCRIPTION: Lot 78, South Creek Subdivision, A Subdivision In Hidalgo County, Texas, According To The Map Or Plat Thereof, Recorded In Volume 39, Page 144, Map Records Of Hidalgo County, Texas.

S4225-00-000-0078-00

PROPERTY LOCATION: 6201 GALAXY DRIVE

JUDGMENT DATE: March 18, 2015

DATE OF TAX SALE: July 7, 2015

YEARS IN JUDGMENT: 2006-2014 SHERIFF'S DEED RECORDED: Sept. 9, 2015

AMOUNT OF JUDGMENT: \$37,194.26 DATE OF TAX RESALE: June 7, 2016

COSTS OF SALE: \$2,205.00

AMOUNT OF BID: \$40,500.00

CURRENT APPRAISED VALUE: \$69,434.00 VALUE AT JUDGMENT: \$77,159.00

| Entity Name | Judgment Amount Due Each Entity | Percentage To Be Received | Amount You Will Receive |
|--------------------------------|---------------------------------|---------------------------------|----------------------------|
| Pharr-San Juan-Alamo ISD | \$17,848.87 | 47% | \$17,998.65 |
| City of Pharr | \$9,062.11 | 24% | \$9,190.80 |
| South Texas I.S.D. | \$636.24 | 2% | \$765.90 |
| South Texas College | \$2,045.96 | 6% | \$2,297.70 |
| Hidalgo County | \$6,766.23 | 18% | \$6,893.10 |
| Hidalgo Co. Drain. Dist. No. 1 | \$834.85 | 3% | \$1,148.85 |

COMMENTS: PLEASE APPLY PROCEEDS PURSUANT TO TEXAS PROPERTY TAX CODE SECTION 34.06 (B) - (E). JUDGMENT YEARS ARE TO BE PAID BEFORE POST JUDGMENT YEARS. ANY REMAINING BALANCE SHOULD BE REMOVED.





STYLE OF CASE: T-0557-13-E; PHARR - SAN JUAN - ALAMO INDEPENDENT SCHOOL DISTRICT AND SOUTH TEXAS COLLEGE VS CRISANTO GARCIA, III

LEGAL DESCRIPTION: All Of Lot 118, Crown Point Estates Phase 2, An Addition To The City Of Pharr, Hidalgo County, Texas, According To The Map Recorded In Volume 31, Page 63, Map Records In The Office Of The County Clerk Of Hidalgo County, Texas.

C9520-02-000-0118-00

PROPERTY LOCATION: 3804 SILVER LANE

JUDGMENT DATE: Oct. 30, 2014 DATE OF TAX SALE: July 7, 2015

YEARS IN JUDGMENT: 1997-2013 SHERIFF'S DEED RECORDED: Sept. 9, 2015

AMOUNT OF JUDGMENT: \$18,109.40 DATE OF TAX RESALE: June 7, 2016

COSTS OF SALE: \$1,166.00

AMOUNT OF BID: \$17,000.00

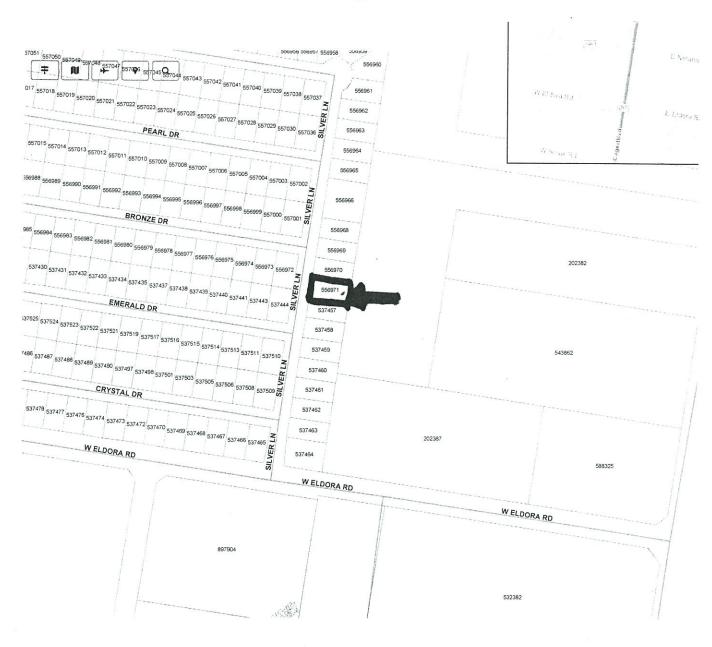
CURRENT APPRAISED VALUE: \$26,577.00 **VALUE AT JUDGMENT: \$26,577.00**

| Entity Name | Judgment Amount Due Each Entity | Percentage To Be Received | Amount You Will Receive |
|--------------------------------|---------------------------------|---------------------------------|----------------------------|
| Pharr-San Juan-Alamo ISD | \$9,483.63 | 52% | \$8,233.68 |
| City of Pharr | \$3,940.89 | 22% | \$3,483.48 |
| South Texas I.S.D. | \$254.15 | 1% | \$158.34 |
| South Texas College | \$816.55 | 5% | \$791.70 |
| Hidalgo County | \$3,283.85 | 18% | \$2,850.12 |
| Hidalgo Co. Drain. Dist. No. 1 | \$330.33 | 2% | \$316.68 |

COMMENTS: PLEASE APPLY PROCEEDS PURSUANT TO TEXAS PROPERTY TAX CODE SECTION 34.06 (B) - (E). JUDGMENT YEARS ARE TO BE PAID BEFORE POST JUDGMENT YEARS. ANY REMAINING BALANCE SHOULD BE REMOVED.

BIDDER: Tax Ranch LLC, 3910 W. Freddy Gonzalez, Edinburg, TX 78539





STYLE OF CASE: T-299-09-B; PHARR - SAN JUAN - ALAMO INDEPENDENT SCHOOL DISTRICT AND SOUTH TEXAS COLLEGE VS KEENBE INVESTMENTS INC.

LEGAL DESCRIPTION: Lot 14, Block 15, Citrus Bay Subdivision, An Addition To The City Of Pharr, Hidalgo County, Texas, As Described In Volume 1754, Page 55, Deed Records Of Hidalgo County, Texas.

C4700-00-015-0014-00

PROPERTY LOCATION: 410 PALM WAY

JUDGMENT DATE: Sept. 8, 2015 DATE OF TAX SALE: Dec. 1, 2015

YEARS IN JUDGMENT: 1987-2014 SHERIFF'S DEED RECORDED: Dec. 29, 2015

AMOUNT OF JUDGMENT: \$22,566.32 DATE OF TAX RESALE: June 7, 2016

COSTS OF SALE: \$2,436.00

AMOUNT OF BID: \$15,100.00

CURRENT APPRAISED VALUE: \$19,800.00 VALUE AT JUDGMENT: \$

| Entity Name | Judgment Amount Due Each Entity | Percentage To Be Received | Amount You Will Receive |
|--------------------------------|------------------------------------|---------------------------------|----------------------------|
| Pharr-San Juan-Alamo ISD | \$11,427.93 | 52% | \$6,585.28 |
| City of Pharr | \$5,181.08 | 23% | \$2,912.72 |
| South Texas I.S.D. | \$347.51 | 1% | \$126.64 |
| South Texas College | \$753.74 | 3% | \$379.92 |
| Hidalgo County | \$4,144.04 | 18% | \$2,279.52 |
| Hidalgo Co. Drain. Dist. No. 1 | \$712.02 | 3% | \$379.92 |

COMMENTS: PLEASE APPLY PROCEEDS PURSUANT TO TEXAS PROPERTY TAX CODE SECTION 34.06 (B) - (E). JUDGMENT YEARS ARE TO BE PAID BEFORE POST JUDGMENT YEARS. ANY REMAINING BALANCE SHOULD BE REMOVED.



STYLE OF CASE: T-299-09-B; PHARR - SAN JUAN - ALAMO INDEPENDENT SCHOOL DISTRICT AND SOUTH TEXAS COLLEGE VS KEENBE INVESTMENTS INC.

LEGAL DESCRIPTION: Lot 15, Block 15, Citrus Bay Subdivision, An Addition To The City Of Pharr, Hidalgo County, Texas, As Described In Volume 1754, Page 55, Deed Records Of Hidalgo County, Texas.

C4700-00-015-0015-00

PROPERTY LOCATION: 412 PALM WAY

JUDGMENT DATE: Sept. 8, 2015 DATE OF TAX SALE: Dec. 1, 2015

YEARS IN JUDGMENT: 1987-2014 SHERIFF'S DEED RECORDED: Dec. 29, 2015

AMOUNT OF JUDGMENT: \$22,566.32 DATE OF TAX RESALE: June 7, 2016

COSTS OF SALE: \$2,436.00

AMOUNT OF BID: \$15,100.00

CURRENT APPRAISED VALUE: \$19,800.00 VALUE AT JUDGMENT: \$19,800.00

| Entity Name | Judgment Amount Due Each Entity | Percentage To Be Received | Amount You Will Receive |
|--------------------------------|------------------------------------|---------------------------------|----------------------------|
| Pharr-San Juan-Alamo ISD | \$11,427.93 | 51% | \$6,458.64 |
| City of Pharr | \$5,181.08 | 23% | \$2,912.72 |
| South Texas I.S.D. | \$347.51 | 2% | \$253.28 |
| South Texas College | \$753.74 | 3% | \$379.92 |
| Hidalgo County | \$4,144.04 | 18% | \$2,279.52 |
| Hidalgo Co. Drain. Dist. No. 1 | \$712.02 | 3% | \$379.92 |

COMMENTS: PLEASE APPLY PROCEEDS PURSUANT TO TEXAS PROPERTY TAX CODE SECTION 34.06 (B) - (E). JUDGMENT YEARS ARE TO BE PAID BEFORE POST JUDGMENT YEARS. ANY REMAINING BALANCE SHOULD BE REMOVED.





STYLE OF CASE: T-299-09-B; PHARR - SAN JUAN - ALAMO INDEPENDENT SCHOOL DISTRICT AND SOUTH TEXAS COLLEGE VS KEENBE INVESTMENTS INC.

LEGAL DESCRIPTION: Lot 13, Block 15, Citrus Bay, Unit No. 2, An Addition To The City Of Pharr, Hidalgo County, Texas, According To The Map Or Plat Thereof, Recorded In Volume 19, Page 12, Map Records Of Hidalgo County, Texas.

C4700-00-015-0013-00

PROPERTY LOCATION: 408 PALM WAY

JUDGMENT DATE: Sept. 8, 2015 DATE OF TAX SALE: Dec. 1, 2015

YEARS IN JUDGMENT: 1987-2014 SHERIFF'S DEED RECORDED: Dec. 29, 2015

AMOUNT OF JUDGMENT: \$19,062.78 DATE OF TAX RESALE: June 7, 2016

COSTS OF SALE: \$2,436.00

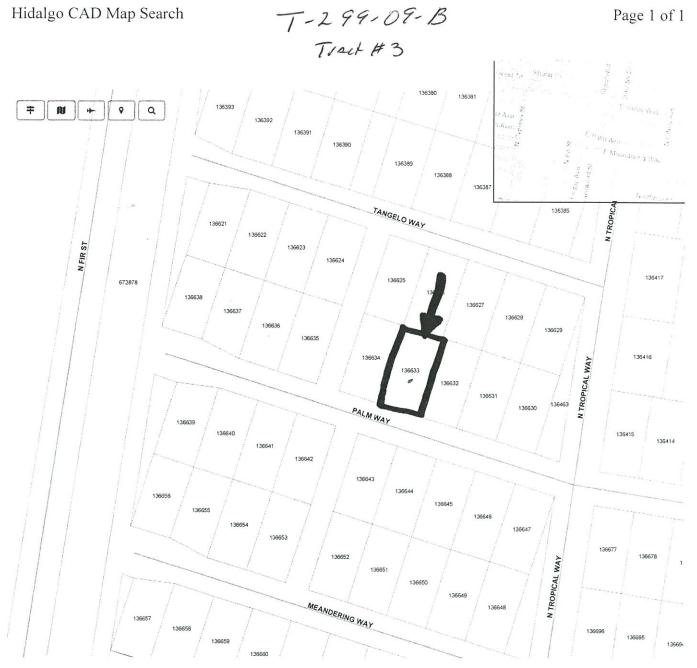
AMOUNT OF BID: \$19,100.00

CURRENT APPRAISED VALUE: \$19,800.00 VALUE AT JUDGMENT: \$19,800.00

| Entity Name | Judgment Amount Due Each Entity | Percentage To Be Received | Amount You Will Receive |
|--------------------------------|------------------------------------|---------------------------------|----------------------------|
| Pharr-San Juan-Alamo ISD | \$9,720.37 | 51% | \$8,498.64 |
| City of Pharr | \$4,332.24 | 23% | \$3,832.72 |
| South Texas I.S.D. | \$283.02 | 1% | \$166.64 |
| South Texas College | \$753.74 | 4% | \$666.56 |
| Hidalgo County | \$3,534.16 | 19% | \$3,166.16 |
| Hidalgo Co. Drain. Dist. No. 1 | \$439.25 | 2% | \$333.28 |

COMMENTS: PLEASE APPLY PROCEEDS PURSUANT TO TEXAS PROPERTY TAX CODE SECTION 34.06 (B) - (E). JUDGMENT YEARS ARE TO BE PAID BEFORE POST JUDGMENT YEARS. ANY REMAINING BALANCE SHOULD BE REMOVED.





STYLE OF CASE: T-0063-13-J; PHARR - SAN JUAN - ALAMO INDEPENDENT SCHOOL DISTRICT AND SOUTH TEXAS COLLEGE VS MARIA ELENA ARCE RAMIREZ

LEGAL DESCRIPTION: Lot 10, Villa Espana Estates, An Addition To The City Of Pharr, Hidalgo County, Texas, According To The Map Or Plat Thereof, Recorded In Volume 36, Page 169B, Map Records Of Hidalgo County, Texas.

V3630-00-000-0010-00

Property Location: 1602 CALLE ESPANA

JUDGMENT DATE: Sept. 24, 2015 DATE OF TAX SALE: March 1, 2016

YEARS IN JUDGMENT: 2004-2014 SHERIFF'S DEED RECORDED: April 26, 2016

AMOUNT OF JUDGMENT: \$16,226.72 DATE OF TAX RESALE: June 7, 2016

COSTS OF SALE: \$1,337.00

AMOUNT OF BID: \$21,500.00

CURRENT APPRAISED VALUE: \$34,321.00 VALUE AT JUDGMENT: \$34,321.00

| Entity Name | Judgment Amount Due Each Entity | Percentage To Be Received | Amount You Will Receive |
|--------------------------------|------------------------------------|---------------------------------|----------------------------|
| Pharr-San Juan-Alamo ISD | \$7,836.94 | 48% | \$9,678.24 |
| City of Pharr | \$3,541.43 | 22% | \$4,435.86 |
| South Texas I.S.D. | \$263.40 | 2% | \$403.26 |
| South Texas College | \$881.64 | 5% | \$1,008.15 |
| Hidalgo County | \$3,340.44 | 21% | \$4,234.23 |
| Hidalgo Co. Drain. Dist. No. 1 | \$362.87 | 2% | \$403.26 |

COMMENTS: PLEASE APPLY PROCEEDS PURSUANT TO TEXAS PROPERTY TAX CODE SECTION 34.06 (B) - (E). JUDGMENT YEARS ARE TO BE PAID BEFORE POST JUDGMENT YEARS. ANY REMAINING BALANCE SHOULD BE REMOVED.

BIDDER: Arthur V. Torres, 1000 E. Vermont Avenue, Unit 1106 McAllen, TX 78503



T-0063-13-5



STYLE OF CASE: T-058-10-B; HIDALGO COUNTY, HIDALGO COUNTY DRAINAGE DISTRICT # 1 AND CITY OF PHARR VS JOSE (AMADO) GALINDO

LEGAL DESCRIPTION: Lot Two (2), Block Five (5), Hidalgo Park Estates, Hidalgo County, Texas, According To The Map Or Plat Thereof Recorded In The Office Of The County Clerk Of Hidalgo County, Texas And More Particularly Described In That Deed Dated October 6, 1993 From Hidalgo Park Estates, Inc. To Jose Galindo (Amado), Recorded In Document No. 894753, Official Records, Hidalgo County, Texas.

H2650-00-005-0002-00

PROPERTY LOCATION: 304 JEAN DRIVE

JUDGMENT DATE: Aug. 5, 2013 DATE OF TAX SALE: Feb. 3, 2015

YEARS IN JUDGMENT: 1989-2012 SHERIFF'S DEED RECORDED: April. 17, 2015

AMOUNT OF JUDGMENT: \$11,697.94 DATE OF TAX RESALE: June 7, 2016

COSTS OF SALE: \$2,159.00

AMOUNT OF BID: \$14,100.00

CURRENT APPRAISED VALUE: \$12,500.00 VALUE AT JUDGMENT: \$15,353.00

| 7 - 7 | | | |
|--------------------------------|---------------------------------|---------------------------------|----------------------------|
| Entity Name | Judgment Amount Due Each Entity | Percentage To Be Received | Amount You Will Receive |
| Pharr-San Juan-Alamo ISD | \$7,030.75 | 59% | \$7,045.19 |
| City of Pharr | \$3,218.69 | 28% | \$3,343.48 |
| South Texas I.S.D. | \$81.21 | 1% | \$119.41 |
| South Texas College | \$256.90 | 2% | \$238.82 |
| Hidalgo County | \$998.89 | 9% | \$1,074.69 |
| Hidalgo Co. Drain. Dist. No. 1 | \$111.50 | 1% | \$119.41 |

COMMENTS: PLEASE APPLY PROCEEDS PURSUANT TO TEXAS PROPERTY TAX CODE SECTION 34.06 (B) - (E). JUDGMENT YEARS ARE TO BE PAID BEFORE POST JUDGMENT YEARS. ANY REMAINING BALANCE SHOULD BE REMOVED.

BIDDER: Maria D. Mendoza, 312 Jean Drive, Pharr, TX 78577



STYLE OF CASE: T-1100-05-B; MONTE ALTO INDEPENDENT SCHOOL DISTRICT, HIDALGO COUNTY AND SOUTH TEXAS COLLEGE VS DIMAS MARTINEZ A/K/A DIMAS MARTINEZ, SR. INDIVIDUALLY AND AS A PARTNER OF REYNA & MARTINEZ

LEGAL DESCRIPTION: Lots 1-12, Block 3, Jessup's Subdivision, Lots 1-12, Block 4, Jessup's Subdivision, and Lots 1-6, Block 5, Jessup's Subdivision, A Subdivision In Hidalgo County, Texas, According To The Map Or Plat Thereof, Recorded In Volume 8, Page 36, Map Records Of Hidalgo County, Texas. 30 Tracts Combined Sale

PROPERTY LOCATION: SEE MAP

JUDGMENT DATE: Jan. 13, 2016

DATE OF TAX SALE: March 1, 2016

YEARS IN JUDGMENT: 1995-2014 SHERIFF'S DEED RECORDED: April 25, 2016

AMOUNT OF JUDGMENT: \$120,450.20 DATE OF TAX RESALE: June 7, 2016

COSTS OF SALE: \$16,907.00

AMOUNT OF BID: \$29,000.00

CURRENT APPRAISED VALUE: \$198,630.00 VALUE AT JUDGMENT: \$198,630.00

| CORRENT ATTRAISED VALUE: \$170,030.00 | | VALUE AT SUDGMENT: \$170,030.00 | |
|---------------------------------------|------------------------------------|---------------------------------|----------------------------|
| Entity Name | Judgment Amount Due Each Entity | Percentage To Be Received | Amount You Will Receive |
| Monte Alto I.S.D. | \$72,563.46 | 60% | \$7,255.80 |
| South Texas I.S.D. | \$2,215.08 | 2% | \$241.86 |
| South Texas College | \$6,523.54 | 5% | \$604.65 |
| Hidalgo County | \$27,902.11 | 23% | \$2,781.39 |
| Hidalgo Co. Drain. Dist. No. 1 | \$3,021.24 | 3% | \$362.79 |
| Hidalgo Co. E. S. D. No. 2 | \$1,553.65 | 1% | \$120.93 |
| Delta Lake Irrig. Dist. | \$6,671.12 | 6% | \$725.58 |

COMMENTS: PLEASE APPLY PROCEEDS PURSUANT TO TEXAS PROPERTY TAX CODE SECTION 34.06 (B) - (E). JUDGMENT YEARS ARE TO BE PAID BEFORE POST JUDGMENT YEARS. ANY REMAINING BALANCE SHOULD BE REMOVED.

BIDDER: James P. Atkins, 2408 Kiwi Avenue, McAllen, TX 78504



